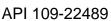
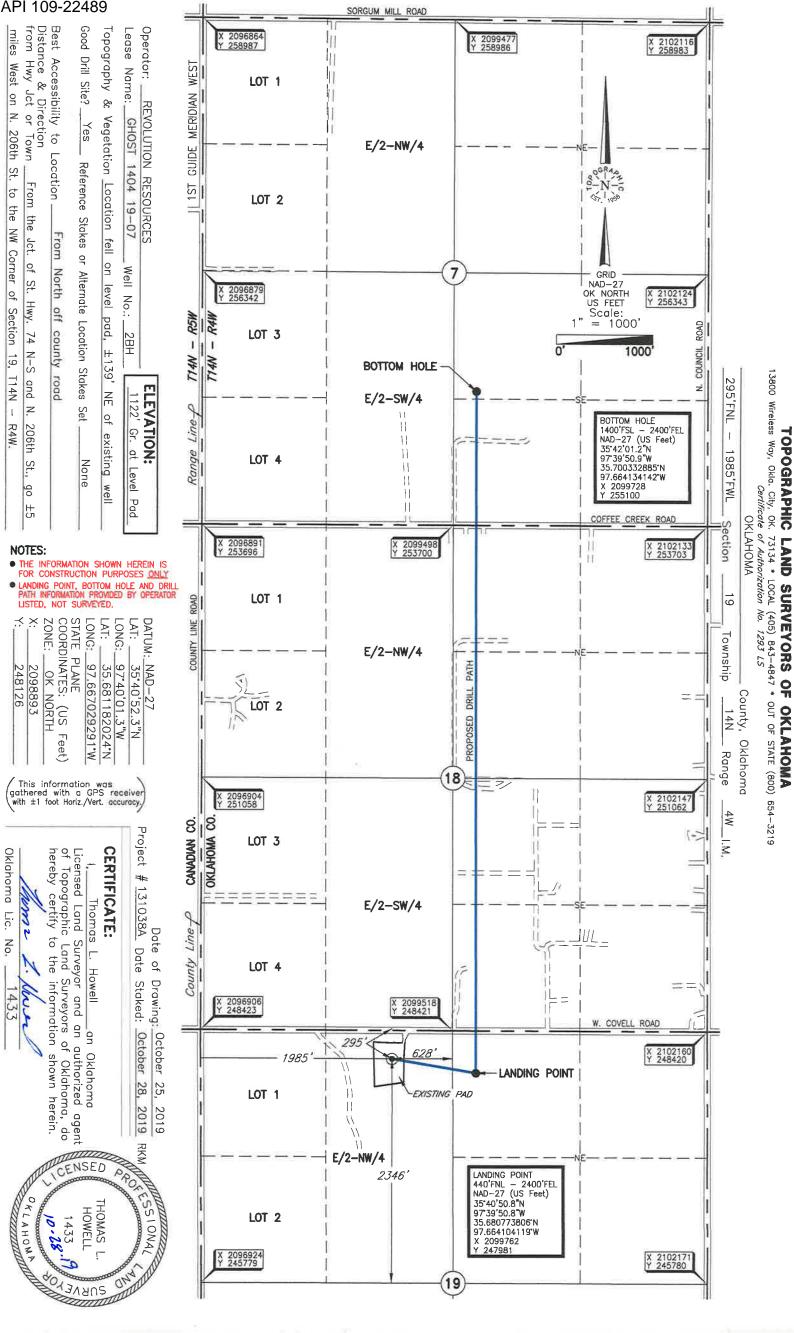
PI NUMBER: 109 22489 prizontal Hole Oil & Gas	OKLAHOMA CORPORATION COMMISSION OIL & GAS CONSERVATION DIVISION P.O. BOX 52000 OKLAHOMA CITY, OK 73152-2000 (Rule 165:10-3-1)	Approval Date: 11/18/2019 Expiration Date: 05/18/2021
WELL LOCATION: Sec: 19 Twp: 14N Rge: 4W	PERMIT TO DRILL County: OKLAHOMA	
SPOT LOCATION: NW NE NE NW	FEET FROM QUARTER: FROM NORTH FROM WEST SECTION LINES: 295 1985	
Lease Name: GHOST 1404 19-07	Well No: 2BH We	II will be 295 feet from nearest unit or lease boundary.
Operator REVOLUTION RESOURCES LLC Name:	Telephone: 4055345232	OTC/OCC Number: 24162 0
REVOLUTION RESOURCES LLC 14301 CALIBER DR STE 110 OKLAHOMA CITY, OK		RESOURCES LLC R DR. STE 110 HTY OK 73134
Formation(s) (Permit Valid for Listed Form Name 1 HUNTON 2	nations Only): Depth Name 6932 6 7	Depth
3 4	8 9	
5	10	
Spacing Orders: 20212	Location Exception Orders:	Increased Density Orders:
Pending CD Numbers:		Special Orders:
Total Depth: 15134 Ground Elevation: 112	2 Surface Casing: 770	Depth to base of Treatable Water-Bearing FM: 720
Under Federal Jurisdiction: No	Fresh Water Supply Well Drilled: No	Surface Water used to Drill: Yes
PIT 1 INFORMATION	Approved Method for dispose	al of Drilling Fluids:
Type of Pit System: CLOSED Closed System Means St Type of Mud System: WATER BASED		n (REQUIRES PERMIT) PERMIT NO: 19-37067
Chlorides Max: 5000 Average: 2500	D. One time land application H. CLOSED SYSTEM=STE	EL PITS PER OPERATOR REQUEST
Is depth to top of ground water greater than 10ft below bas Within 1 mile of municipal water well? N Wellhead Protection Area? N		
Pit is not located in a Hydrologically Sensitive Area.		
Category of Pit: C		
Liner not required for Category: C Pit Location is NON HSA		

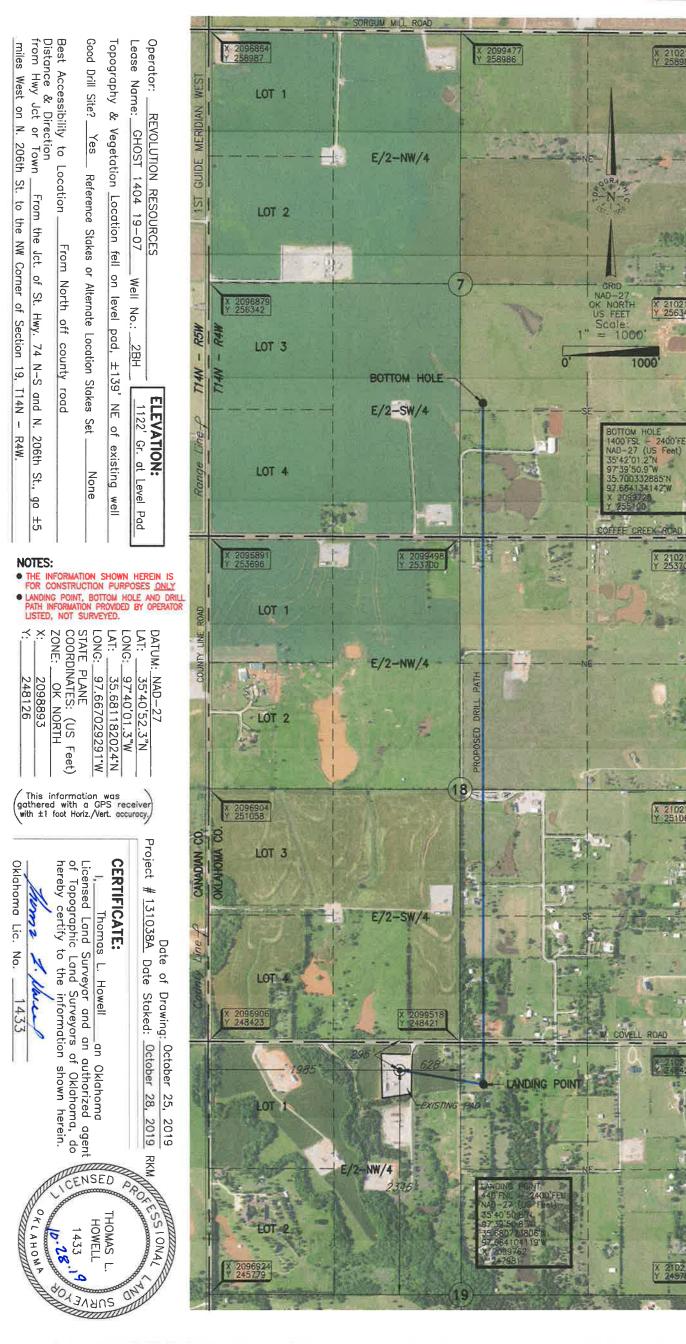
HORIZONTAL HOLE 1

Sec 07 Twp 14N Rge 4W County OKLAHOMA Spot Location of End Point: SW SW NW SE Feet From: SOUTH 1/4 Section Line: 1400 Feet From: EAST 1/4 Section Line: 2400 Depth of Deviation: 6359 Radius of Turn: 573 Direction: 10 Total Length: 7875 Measured Total Depth: 15134 True Vertical Depth: 6932 End Point Location from Lease, Unit, or Property Line: 1400

Notes:	
Category	Description
HYDRAULIC FRACTURING	10/29/2019 - G71 - OCC 165:10-3-10 REQUIRES:
	1) PRIOR TO COMMENCEMENT OF HYDRAULIC FRACTURING OPERATIONS FOR HORIZONTAL WELLS, NOTICE GIVEN FIVE BUSINESS DAYS IN ADVANCE TO OFFSET OPERATORS WITH WELLS COMPLETED IN THE SAME COMMON SOURCE OF SUPPLY WITHIN 1/2 MILE;
	2) WITH NOTICE ALSO GIVEN 48 HOURS IN ADVANCE OF HYDRAULIC FRACTURING ALL WELLS TO BOTH THE OCC CENTRAL OFFICE AND LOCAL DISTRICT OFFICES, USING THE "FRAC NOTICE FORM" FOUND AT THE FOLLOWING LINK: OCCEWEB.COM/OG/OGFORMS.HTML; AND,
	3) THE CHEMICAL DISCLOSURE OF HYDRAULIC FRACTURING INGREDIENTS FOR ALL WELLS TO BE REPORTED TO FRACFOCUS WITHIN 60 DAYS AFTER THE CONCLUSION THE HYDRAULIC FRACTURING OPERATIONS, USING THE FOLLOWING LINK: FRACFOCUS.ORG
SPACING - 20212	11/18/2019 - GB1 - (UNIT) 7, 18, & 19-14N-4W EST WEST EDMOND HUNTON LIME UNIT FOR HNTN







13800 Wireless Way, Okla. Clty, OK. 73134 * LOCAL (405) 843–4847 * OUT OF STATE (800) 654–3219 Certificate of Authorization No. 1293 LS TOPOGRAPHIC LAND SURVEYORS OF OKLAHOMA

OKLAHOMA

N. COUNCIL

295'FNL

I

1985'FWL

Section

19 J

Township

County,

Oklahoma Range

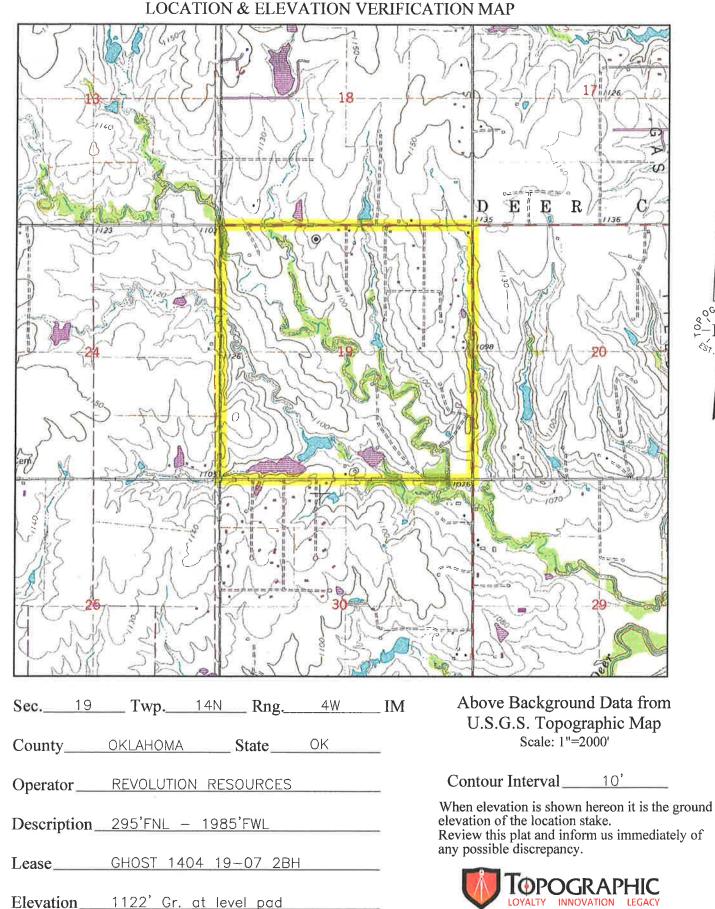
14N

4W

-

TOPOGRAPHIC LAND SURVEYORS OF OKLAHOMA

Surveying and Mapping for the Energy Industry 13800 Wireless Way, Okla. City, OK. 73134 www.topographic.com Telephone Numbers: Local (405) 843-4847 Toll Free (800) 654-3219

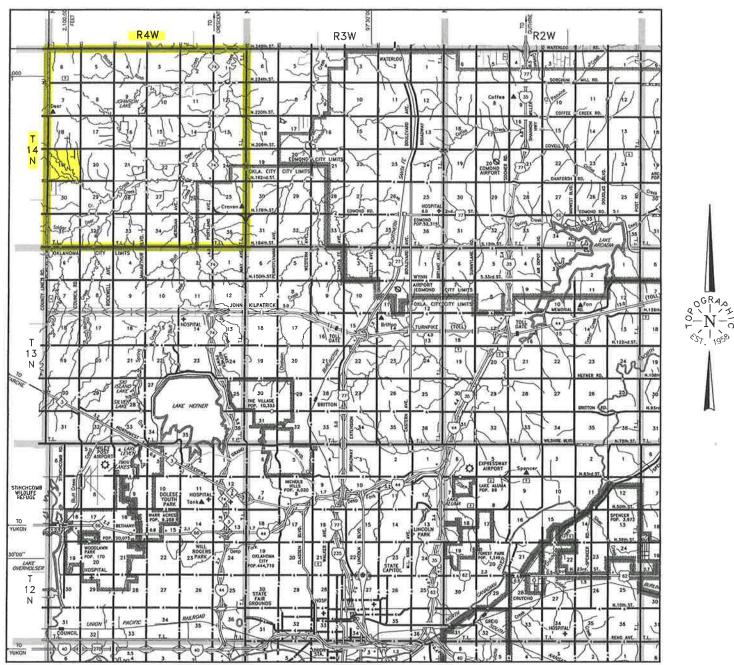


LAND SURVEYORS OF OKLAHOMA

TOPOGRAPHIC LAND SURVEYORS OF OKLAHOMA

Surveying and Mapping for the Energy Industry 13800 Wireless Way, Okla. City, OK. 73134 www.topographic.com Telephone Numbers: Local (405) 843-4847 Toll Free (800) 654-3219

VICINITY MAP



Scale: 1'' = 3 Miles

0

Sec. <u>19</u> Twp. <u>14N</u> Rng. <u>4W</u> IM

County____OKLAHOMA___State___OK___

Operator ____ REVOLUTION RESOURCES

