PI NUMBER: 109 22488 prizontal Hole Oil & Gas	OKLAHOMA CORPORA OIL & GAS CONSERV P.O. BOX OKLAHOMA CITY, ((Rule 165:1	ATION DIVISION 52000 DK 73152-2000	Approval Date: 11/18/2019 Expiration Date: 05/18/2021
	PERMIT TC	DRILL	
WELL LOCATION: Sec: 19 Twp: 14N Rge: 4W	County: OKLAHOMA		
	FEET FROM QUARTER: FROM NORTH FROM SECTION LINES: 315	1985	
Lease Name: GHOST 1404 19-07	Well No: 1BH	,	Nell will be 315 feet from nearest unit or lease boundary.
Operator REVOLUTION RESOURCES LLC Name:	Telephone:	4055345232	OTC/OCC Number: 24162 0
REVOLUTION RESOURCES LLC 14301 CALIBER DR STE 110 OKLAHOMA CITY, OK 7	3134-1016	14301 CALIE	ON RESOURCES LLC BER DR. STE 110
		OKLAHOMA	CITY OK 73134
1 HUNTON 2 3 4 5 Spacing Orders: ²⁰²¹²	6972	6 7 8 9 10	Increased Density Orders:
	Location Exception Orders:		Increased Density Orders:
Pending CD Numbers:			Special Orders:
Total Depth: 15174 Ground Elevation: 1122	Surface Casing: 770)	Depth to base of Treatable Water-Bearing FM: 720
Under Federal Jurisdiction: No	Fresh Water Supply Well Dril	led: No	Surface Water used to Drill: Yes
PIT 1 INFORMATION		Approved Method for disp	osal of Drilling Fluids:
Type of Pit System: CLOSED Closed System Means Ste	el Pits		
Type of Mud System: WATER BASED	D. One time land application (REQUIRES PERMIT) PERMIT NO: 19-370		
Chlorides Max: 5000 Average: 2500 Is depth to top of ground water greater than 10ft below base Within 1 mile of municipal water well? N Wellhead Protection Area? N	of pit? Y	H. CLOSED SYSTEM=S	TEEL PITS PER OPERATOR REQUEST
Pit is not located in a Hydrologically Sensitive Area.			
Category of Pit: C			
Liner not required for Category: C			
Pit Location is NON HSA			
Pit Location Formation: SALT PLAINS			

HORIZONTAL HOLE 1

OKLAHOMA Sec 07 Twp 14N Rge 4W County Spot Location of End Point: NF SF NI\// SW 1/4 Section Line: Feet From: SOUTH 1800 Feet From: WEST 1/4 Section Line: 1100 Depth of Deviation: 6399 Radius of Turn: 573 Direction: 355 Total Length: 7875 Measured Total Depth: 15174 True Vertical Depth: 6972 End Point Location from Lease. Unit, or Property Line: 1100 Notes: Description Category HYDRAULIC FRACTURING 10/29/2019 - G71 - OCC 165:10-3-10 REQUIRES: 1) PRIOR TO COMMENCEMENT OF HYDRAULIC FRACTURING OPERATIONS FOR HORIZONTAL WELLS, NOTICE GIVEN FIVE BUSINESS DAYS IN ADVANCE TO OFFSET OPERATORS WITH

> 2) WITH NOTICE ALSO GIVEN 48 HOURS IN ADVANCE OF HYDRAULIC FRACTURING ALL WELLS TO BOTH THE OCC CENTRAL OFFICE AND LOCAL DISTRICT OFFICES, USING THE "FRAC NOTICE FORM" FOUND AT THE FOLLOWING LINK: OCCEWEB.COM/OG/OGFORMS.HTML; AND,


WELLS COMPLETED IN THE SAME COMMON SOURCE OF SUPPLY WITHIN 1/2 MILE:

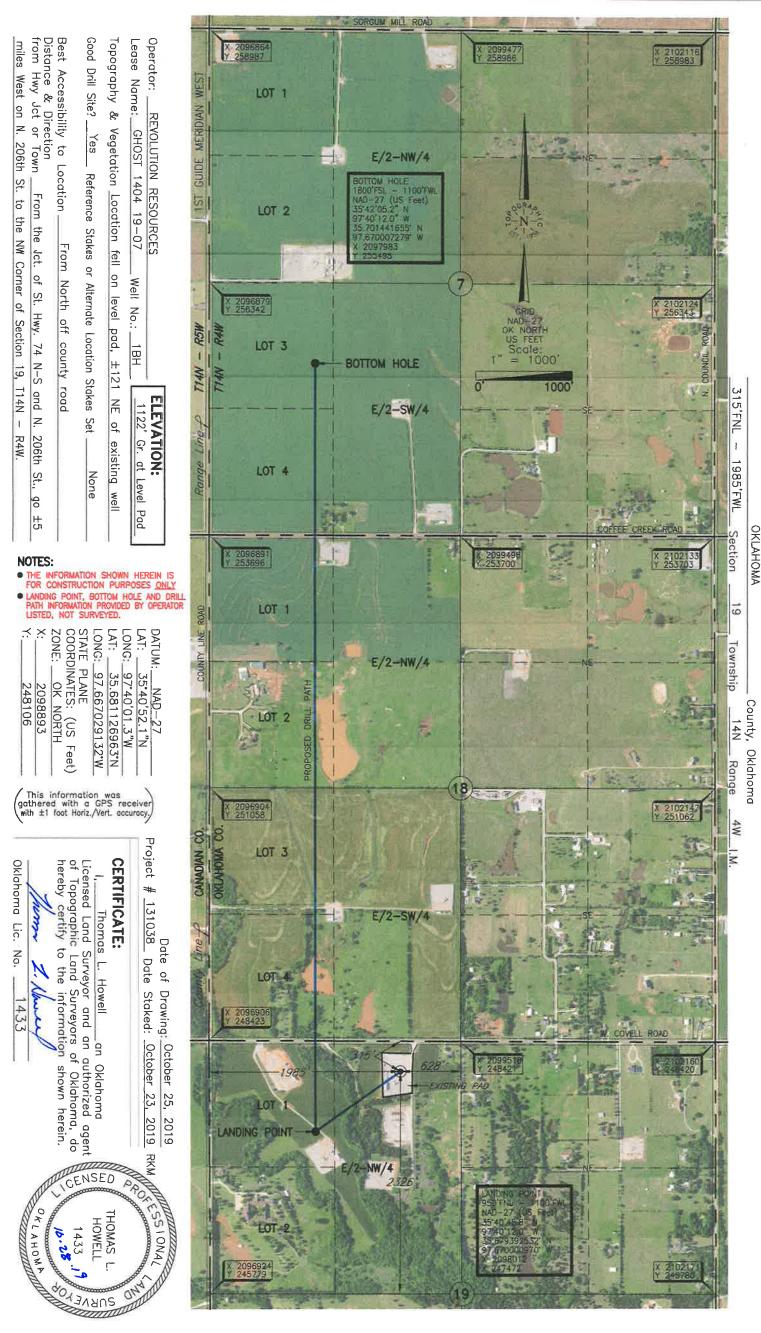
11/18/2019 - GB1 - (UNIT) 7, 18, & 19-14N-4W EST WEST EDMOND HUNTON LIME UNIT FOR HNTN

3) THE CHEMICAL DISCLOSURE OF HYDRAULIC FRACTURING INGREDIENTS FOR ALL WELLS TO BE REPORTED TO FRACFOCUS WITHIN 60 DAYS AFTER THE CONCLUSION THE HYDRAULIC FRACTURING OPERATIONS, USING THE FOLLOWING LINK: FRACFOCUS.ORG

SPACING - 20212

API 109-22488

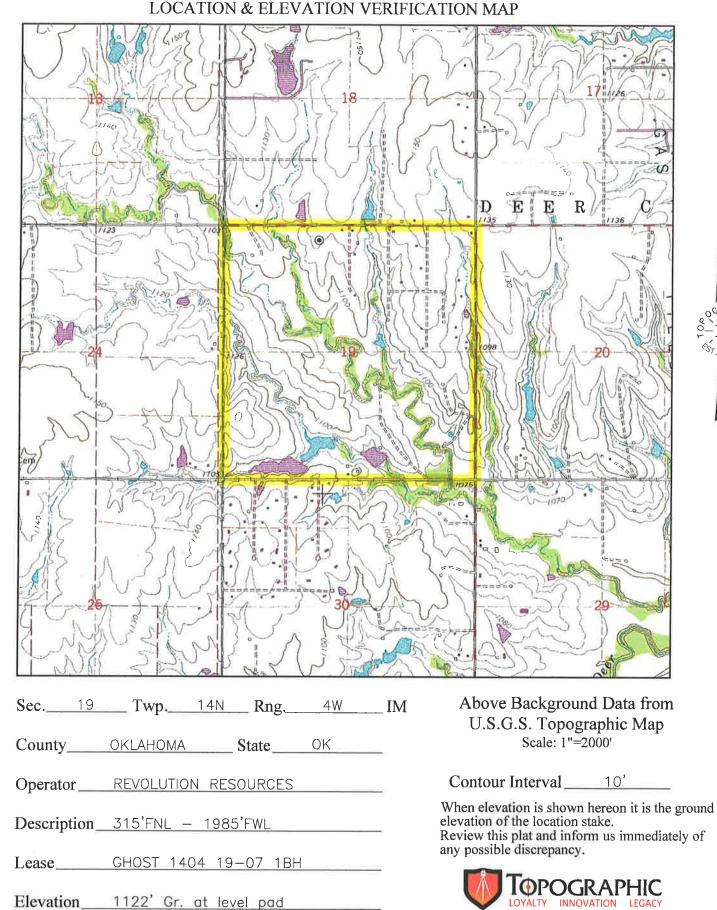




13800 Wireless Woy, Okla. City, OK. 73134 * LOCAL (405) 843–4847 * OUT OF STATE (800) 654–3219 Certificate of Authorization No. 1293 LS TOPOGRAPHIC LAND SURVEYORS OF OKLAHOMA

TOPOGRAPHIC LAND SURVEYORS OF OKLAHOMA

Surveying and Mapping for the Energy Industry 13800 Wireless Way, Okla. City, OK. 73134 www.topographic.com Telephone Numbers: Local (405) 843–4847 Toll Free (800) 654-3219



LAND SURVEYORS OF OKLAHOMA

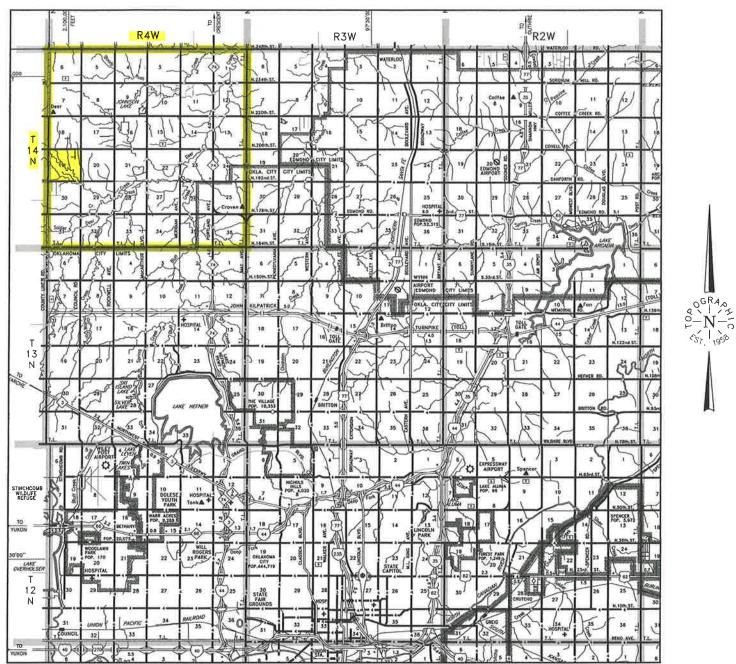
0

1958

TOPOGRAPHIC LAND SURVEYORS OF OKLAHOMA

Surveying and Mapping for the Energy Industry 13800 Wireless Way, Okla. City, OK. 73134 www.topographic.com Telephone Numbers: Local (405) 843-4847 Toll Free (800) 654-3219

VICINITY MAP



Scale: 1'' = 3 Miles

Sec. <u>19</u> Twp. <u>14N</u> Rng. <u>4W</u> IM

County____OKLAHOMA____State___OK____

Operator ____ REVOLUTION RESOURCES

