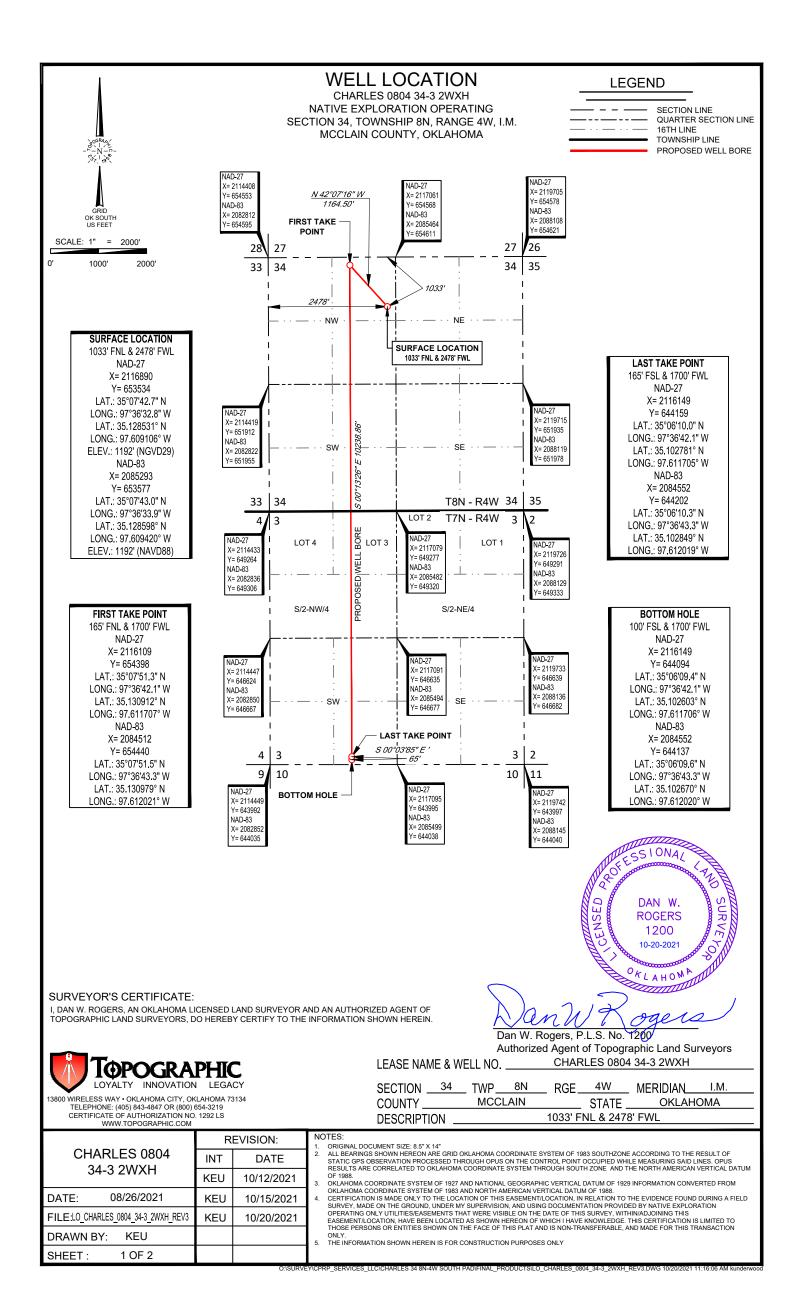
API NUMBER: 087 22326 Multi Unit Oil & Gas	OKLAHOMA CORPOR OIL & GAS CONSEI P.O. BO OKLAHOMA CITY (Rule 16	RVATION DIVISION X 52000 ⁄, OK 73152-2000	Approval Date: 10/26/2021 Expiration Date: 04/26/2023
WELL LOCATION: Section: 34 Township: 8N	Range: 4W County: MC		
SPOT LOCATION: SE SE NE NW	FEET FROM QUARTER: FROM NORTH SECTION LINES: 1033	EROM WEST 2478	
Lease Name: CHARLES	Well No: 0804 34-3 2	WXH Well v	vill be 1033 feet from nearest unit or lease boundary.
Operator Name: NATIVE EXPLORATION OPERATING I	LC Telephone: 4059223610	6	OTC/OCC Number: 24070 0
NATIVE EXPLORATION OPERATING LLC 123 NW 8TH ST OKLAHOMA CITY, OK 73	3102-5804	CARL WAYNE FLYNN 13494 290TH STREET BLANCHARD	OK 73010
	inge Och)		
Formation(s) (Permit Valid for Listed Format			
Name Code 1 WOODFORD 319WDFD	Depth 9677		
Spacing Orders: 681782 681783 720559	Location Exception Orders:	720563	Increased Density Orders: 720716 720562
Pending CD Numbers: No Pending	Working interest owners	notified: ***	Special Orders: No Special
Total Depth: 20527 Ground Elevation: 1192	Surface Casing: 1	500	Depth to base of Treatable Water-Bearing FM: 360
			Deep surface casing has been approved
Under Federal Jurisdiction: No		Approved Method for disposal	of Drilling Fluids:
Fresh Water Supply Well Drilled: No		D. One time land application (R	EQUIRES PERMIT) PERMIT NO: 21-37904
Surface Water used to Drill: Yes		H. (Other)	SEE MEMO
PIT 1 INFORMATION Type of Pit System: CLOSED Closed System M	oops Stool Dits	Category of Pit: C	
Type of Mud System: WATER BASED		Pit Location is:	
Chlorides Max: 5000 Average: 3000		Pit Location Formation:	DUNCAN
Is depth to top of ground water greater than 10ft below	v base of pit? Y		
Within 1 mile of municipal water well? N			
Wellhead Protection Area? N			
Pit <u>is</u> located in a Hydrologically Sensitive Area.			
PIT 2 INFORMATION		Category of Pit: 0	
Type of Pit System: CLOSED Closed System M Type of Mud System: OIL BASED	eans Steel Pits	Liner not required for Category Pit Location is: E	
Chlorides Max: 300000 Average: 200000		Pit Location Formation:	
Is depth to top of ground water greater than 10ft below	v base of pit? Y		
Within 1 mile of municipal water well? N			
Wellhead Protection Area? N			
Pit <u>is</u> located in a Hydrologically Sensitive Area.			

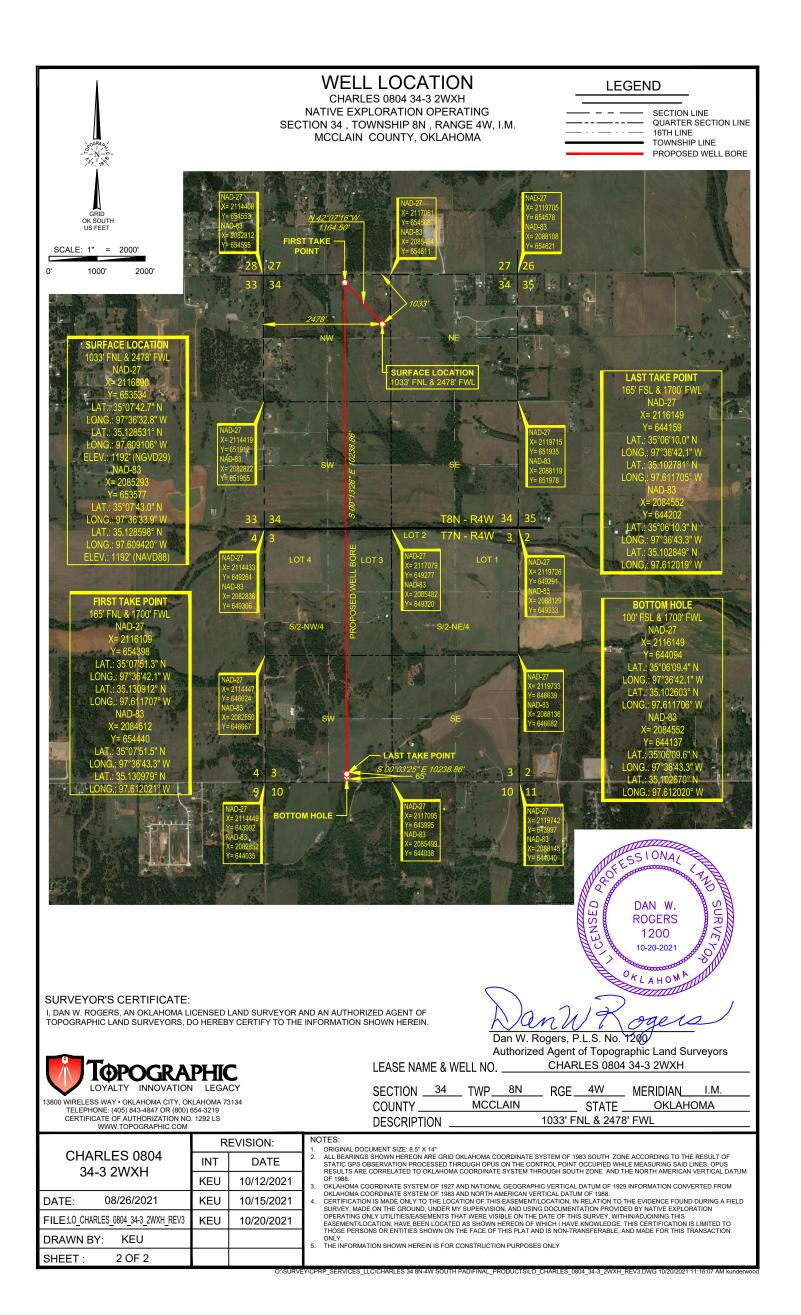
This permit does not address the right of entry or settlement of surface damages. The duration of this permit is 18 MONTHS, except as otherwise provided by Rule 165: 10-3-1. Rule 165: 10-3-4 (c) (7) (e) - The Operator shall give 24 Hours notice by telephone to the appropriate District Office of the Conservation Division as to when Surface Casing will be run.

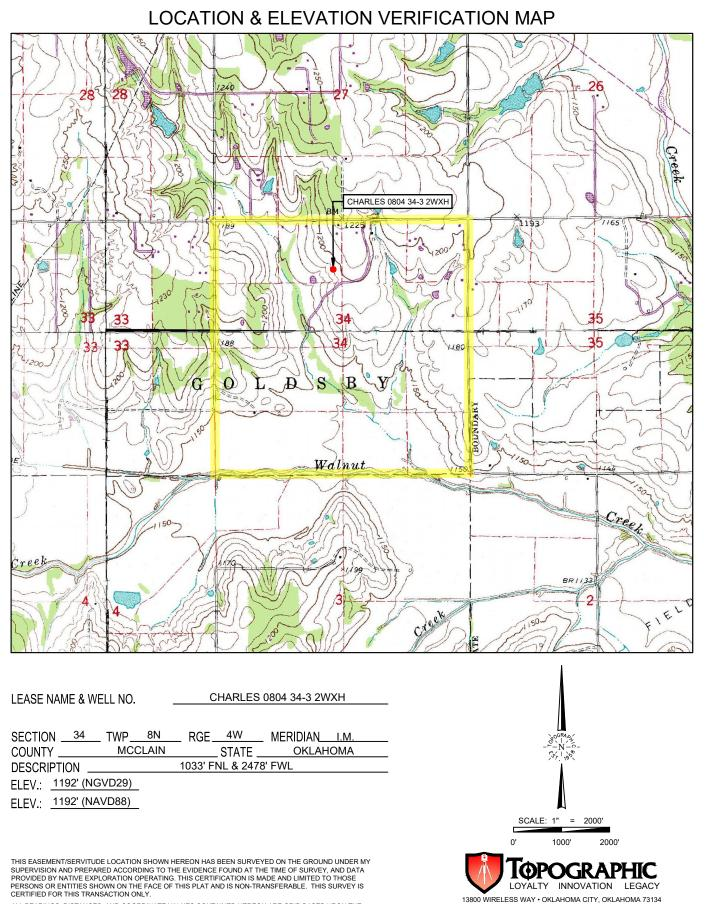
Section: 3 Township: 7N Range: 4W Meridian: IM Total Length: 10238 County: MCCLAIN Measured Total Depth: 20527	
County: MCCLAIN Measured Total Depth: 20527	: 4W Meridian: IM Total Length: 10238
	Measured Total Depth: 20527
Spot Location of End Point: SE SW True Vertical Depth: 9677	SE SW True Vertical Depth: 9677
Feet From: SOUTH 1/4 Section Line: 100 End Point Location from	4 Section Line: 100 End Point Location from
Feet From: WEST 1/4 Section Line: 1700 Lease, Unit, or Property Line: 100	4 Section Line: 1700 Lease, Unit, or Property Line: 100

NOTES:	
Category	Description
DEEP SURFACE CASING	[10/26/2021 - GC2] - APPROVED; NOTIFY OCC FIELD INSPECTOR IMMEDIATELY OF ANY LOSS OF CIRCULATION OR FAILURE TO CIRCULATE CEMENT TO SURFACE ON ANY CONDUCTOR OR SURFACE CASING
HYDRAULIC FRACTURING	[10/26/2021 - GC2] - OCC 165:10-3-10 REQUIRES:
	1) NOTICE SHALL BE GIVEN AT LEAST 5 BUSINESS DAYS PRIOR TO COMMENCEMENT OF HYDRAULIC FRACTURING OPERATIONS ON A HORIZONTAL WELL TO OPERATORS PRODUCING WELLS WITHIN 1 MILE OF THE COMPLETION INTERVAL OF THE SUBJECT WELL. THE NOTICE TO SUCH OPERATORS SHALL CONTAIN THE INFORMATION IN FORM 6000NOO. IF THE HYDRAULIC FRACTURING OPERATIONS SCHEDULE CHANGES AFTER NOTICE HAS BEEN PROVIDED, RESULTING IN A DELAY OF OPERATIONS OF MORE THAN 5 DAYS FROM THE INITIAL NOTICE, NEW NOTICE IS REQUIRED TO BE GIVEN;
	2) NOTICE WILL BE GIVEN TO THE OCC CENTRAL OFFICE AND LOCAL DISTRICT OFFICES AT LEAST 48 HOURS PRIOR TO COMMENCEMENT OF HYDRAULIC FRACTURING OPERATIONS. FORM 6000NHF SHALL BE USED AND IS FOUND AT THIS LINK: OCCEWEB.COM/OG/OGFORMS.HTML; AND,
	3) THE CHEMICAL DISCLOSURE OF HYDRAULIC FRACTURING INGREDIENTS FOR ALL WELLS IS TO BE REPORTED TO FRACFOCUS WITHIN 60 DAYS AFTER THE CONCLUSION OF HYDRAULIC FRACTURING OPERATIONS, FOUND AT FRACFOCUS.ORG
INCREASED DENSITY - 720562	[10/26/2021 - G56] - 3-7N-4W X681782 WDFD 3 WELLS NATIVE EXPLOR OP LLC 9/14/2021
INCREASED DENSITY - 720716	[10/26/2021 - G56] - 34-8N-4W X681783 WDFD 3 WELLS NATIVE EXPLOR OP LLC 9/22/2021
LOCATION EXCEPTION - 720563	[10/26/2021 - G56] - (I.O.) 34-8N-4W & 3-7N-4W X681783 WDFD 34-8N-4W X681782 WDFD 3-7N-4W COMPL INT (34-8N-4W) NCT 150' FNL, NCT 0' FSL, NCT 990' FWL COMPL INT (3-7N-4W) NCT 0' FNL, NCT 150' FSL, NCT 990' FWL NATIVE EXPLOR OP LLC 9/14/2021
МЕМО	[10/26/2021 - GC2] - CLOSED SYSTEM=STEEL PITS PER OPERATOR REQUEST, OBM RETURNED TO VENDOR, CUTTINGS PERMITTED PER DISTRICT
SPACING - 681782	[10/26/2021 - G56] - (640)(HOR) 3-7N-4W EXT 662474 WDFD, OTHERS COMPL INT NCT 165' FNL & FSL, NCT 330' FEL & FWL
SPACING - 681783	[10/26/2021 - G56] - (640)(HOR) 34-8N-4W EXT 662474 WDFD, OTHER COMPL INT NCT 165' FNL & FSL, NCT 330' FEL & FWL
SPACING - 720559	[10/26/2021 - G56] - (I.O.) 34-8N-4W & 3-7N-4W EST MULTIUNIT HORIZONTAL WELL X681783 WDFD 34-8N-4W X681782 WDFD 3-7N-4W 50% 34-8N-4W 50% 3-7N-4W NATIVE EXPLOR OP LLC 9/14/2021

This permit does not address the right of entry or settlement of surface damages. The duration of this permit is 18 MONTHS, except as otherwise provided by Rule 165: 10-3-1. Rule 165: 10-3-4 (c) (7) (e) - The Operator shall give 24 Hours notice by telephone to the appropriate District Office of the Conservation Division as to when Surface Casing will be run.







ALL BEARINGS, DISTANCES, AND COORDINATE VALUES CONTAINED HEREON ARE GRID BASED UPON THE OKLAHOMA STATE PLANE COORDINATE SYSTEM, SOUTH ZONE OF THE NORTH AMERICAN DATUM, U.S. SURVEY FEET.

TELEPHONE: (405) 843-4847 OR (800) 654-3219 CERTIFICATE OF AUTHORIZATION NO. 1292 LS WWW.TOPOGRAPHIC.COM

