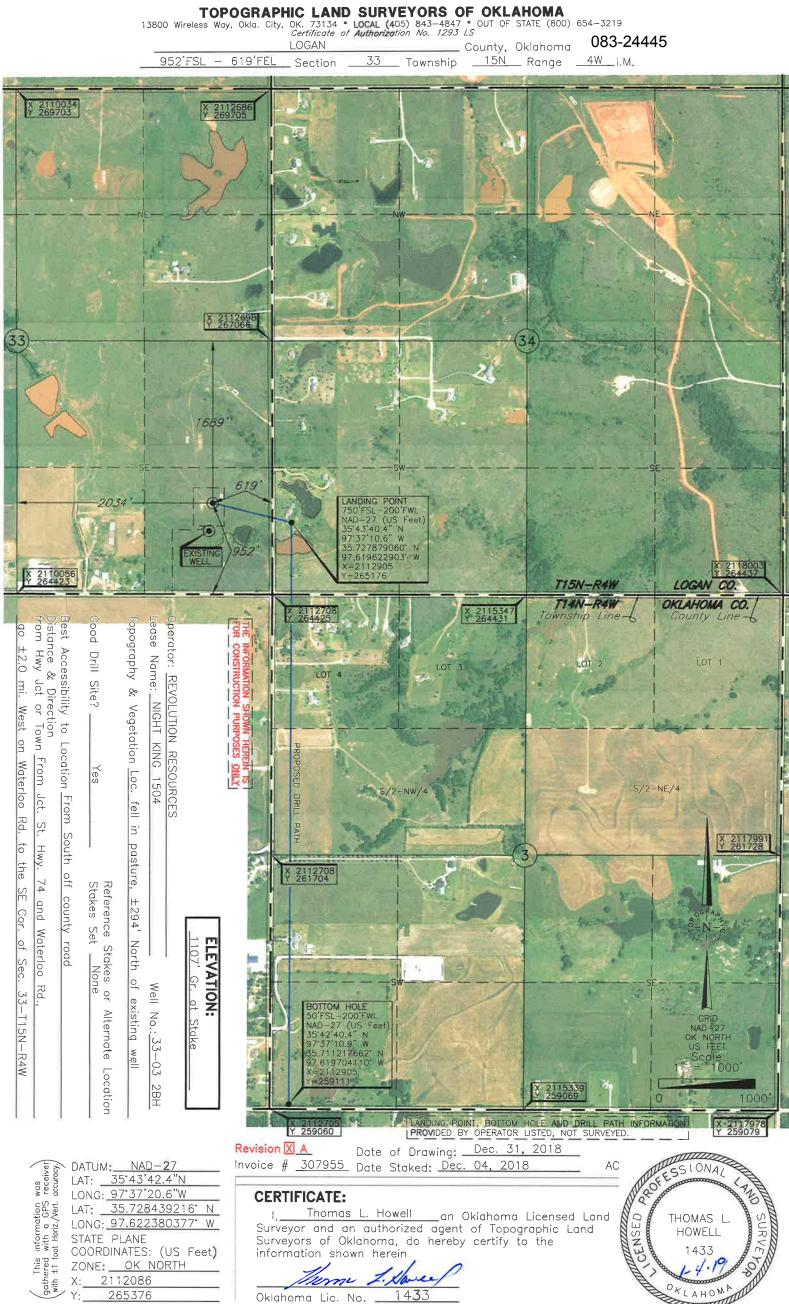
PI NUMBER: 083 24445 rizontal Hole Oil & Gas	OKLAHOMA CORPORATION COMMISSION OIL & GAS CONSERVATION DIVISION P.O. BOX 52000 OKLAHOMA CITY, OK 73152-2000 (Rule 165:10-3-1)			01/18/2019 07/18/2020
	PE	RMIT TO DRILL		
	County: LOGAN EET FROM QUARTER: FROM SOL ECTION LINES: 952			
Lease Name: NIGHT KING 1504 33-03	Well No: 2Bł	4	Well will be 619 feet from neares	unit or lease boundary.
Operator REVOLUTION RESOURCES LLC Name:		Telephone: 4055345232	OTC/OCC Number:	24162 0
REVOLUTION RESOURCES LLC 14301 CALIBER DR STE 110			2013 REVOCABLE TRUST AGR	EEMENT, DATED
	3134-1016	MAY 7, 2		
OREAHOMA CITT, OR 7.	5154-1010		AGMOOR	
		EDMONE	O OK 73	034
Name 1 HUNTON 2 3	Depth 6605	Name 6 7 8	Depth	
4		9		
5		10		
Spacing Orders: 20212	Location Exception Orde	rs:	Increased Density Orders:	
Pending CD Numbers:			Special Orders:	
Total Depth: 13037 Ground Elevation: 1107	Surface Cas	ing: 800	Depth to base of Treatable Water-	Bearing FM: 580
Under Federal Jurisdiction: No	Fresh Water Supply Well Drilled: No		Surface Water us	ed to Drill: Yes
PIT 1 INFORMATION		Approved Method for	disposal of Drilling Fluids:	
Type of Pit System: CLOSED Closed System Means Stee	el Pits			
Type of Mud System: WATER BASED			plication (REQUIRES PERMIT) M=STEEL PITS PER OPERATOR REQUES	PERMIT NO: 18-3606
Chlorides Max: 5000 Average: 2000 Is depth to top of ground water greater than 10ft below base Within 1 mile of municipal water well? N Wellhead Protection Area? N	of pit? Y	H. GLOSED STOTE	MESTEEL FITS FER OFERATOR REQUES	1
Pit is located in a Hydrologically Sensitive Area.				
Category of Pit: C				
Category of Pit: C Liner not required for Category: C Pit Location is BED AQUIFER				

HORIZONTAL HOLE 1

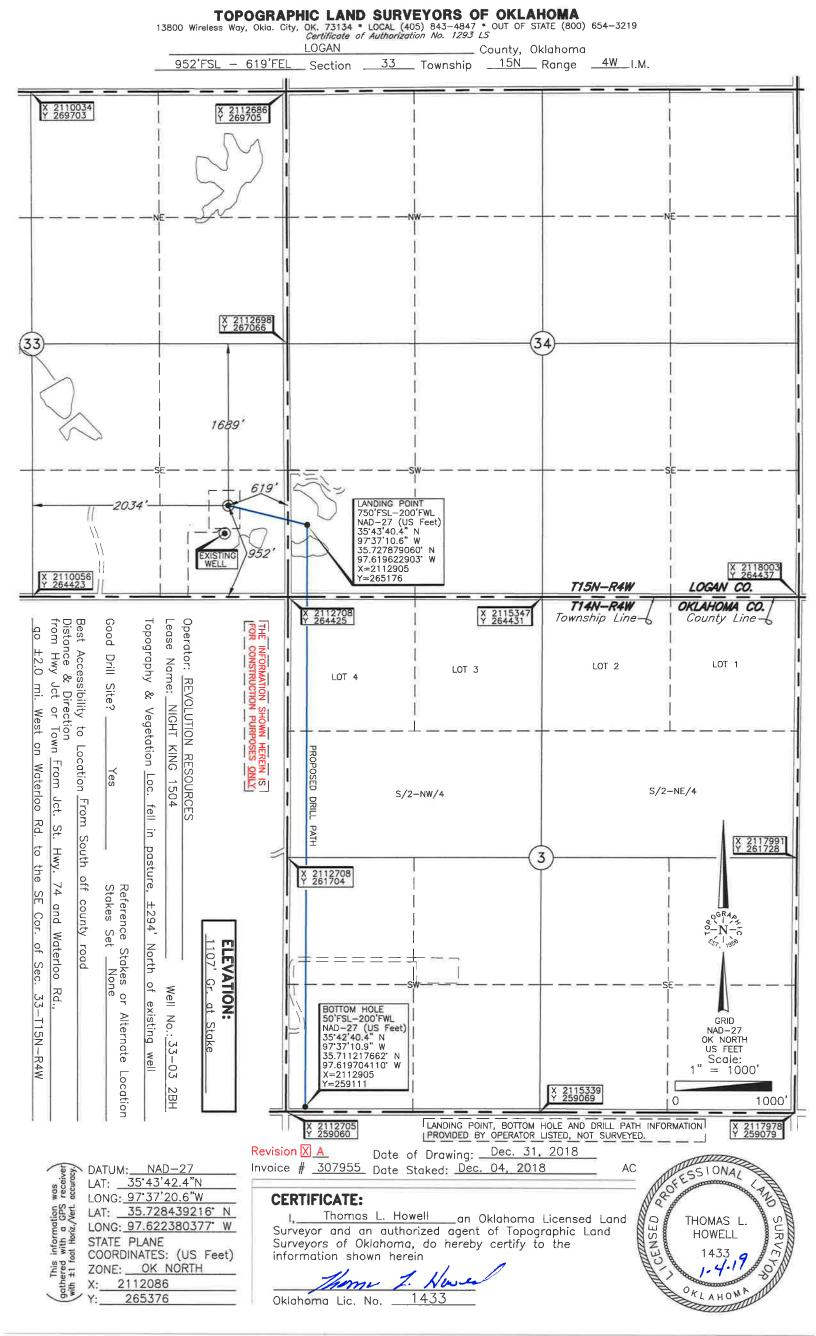
OKLAHOMA Sec 03 Twp 14N Rge 4W County Spot Location of End Point: SW SW SW SW 1/4 Section Line: Feet From: SOUTH 50 Feet From: WEST 1/4 Section Line: 200 Depth of Deviation: 7223 Radius of Turn: 477 Direction: 175 Total Length: 6065 Measured Total Depth: 13037 True Vertical Depth: 6630 End Point Location from Lease. Unit, or Property Line: 50 Notes: Description Category HYDRAULIC FRACTURING 1/10/2019 - G71 - OCC 165:10-3-10 REQUIRES: 1) PRIOR TO COMMENCEMENT OF HYDRAULIC FRACTURING OPERATIONS FOR HORIZONTAL WELLS, NOTICE GIVEN FIVE BUSINESS DAYS IN ADVANCE TO OFFSET OPERATORS WITH WELLS COMPLETED IN THE SAME COMMON SOURCE OF SUPPLY WITHIN 1/2 MILE: 2) WITH NOTICE ALSO GIVEN 48 HOURS IN ADVANCE OF HYDRAULIC FRACTURING ALL WELLS TO BOTH THE OCC CENTRAL OFFICE AND LOCAL DISTRICT OFFICES, USING THE "FRAC NOTICE FORM" FOUND AT THE FOLLOWING LINK: OCCEWEB.COM/OG/OGFORMS.HTML; AND, 3) THE CHEMICAL DISCLOSURE OF HYDRAULIC FRACTURING INGREDIENTS FOR ALL WELLS TO BE REPORTED TO FRACFOCUS WITHIN 60 DAYS AFTER THE CONCLUSION THE HYDRAULIC FRACTURING OPERATIONS, USING THE FOLLOWING LINK: FRACFOCUS.ORG **SPACING - 20212** 1/18/2019 - G58 - (UNIT) 9, 4-14N-4W & S2 S2 33-15N-4W EST WEST EDMOND HUNTON LIME UNIT FOR HNTN SURFACE CASING 1/10/2019 - G71 - MIN. 800' PER ORDER 17920



143 Oklahoma Lic. No.

265376

LAHOMA A



TOPOGRAPHIC LAND SURVEYORS OF OKLAHOMA

Surveying and Mapping for the Energy Industry 13800 Wireless Way, Okla. City, OK. 73134 www.topographic.com Telephone Numbers: Local (405) 843-4847 Toll Free (800) 654-3219 LOCATION & ELEVATION VERIFICATION MAP

28 C) R E E K RING Gravel Pit X 32 = =7 ۲ LOGAN **CO** 138 OKLAHOMA CO Christner Cem 1080 Trailer Park m 2800 Above Background Data from Sec. 33 Twp. 15N Rng. 4W IM U.S.G.S. Topographic Map Scale: 1"=2000' County LOGAN State OK Contour Interval 10' Operator REVOLUTION RESOURCES When elevation is shown hereon it is the ground elevation of the location stake. Description 952'FSL - 619'FEL Review this plat and inform us immediately of any possible discrepancy. Lease_____NIGHT_KING_1504___33-03_2BH IOPOGRAPHIC Elevation 1107' Gr. at Stake LOYALTY INNOVATION LEGACY

LAND SURVEYORS OF OKLAHOMA

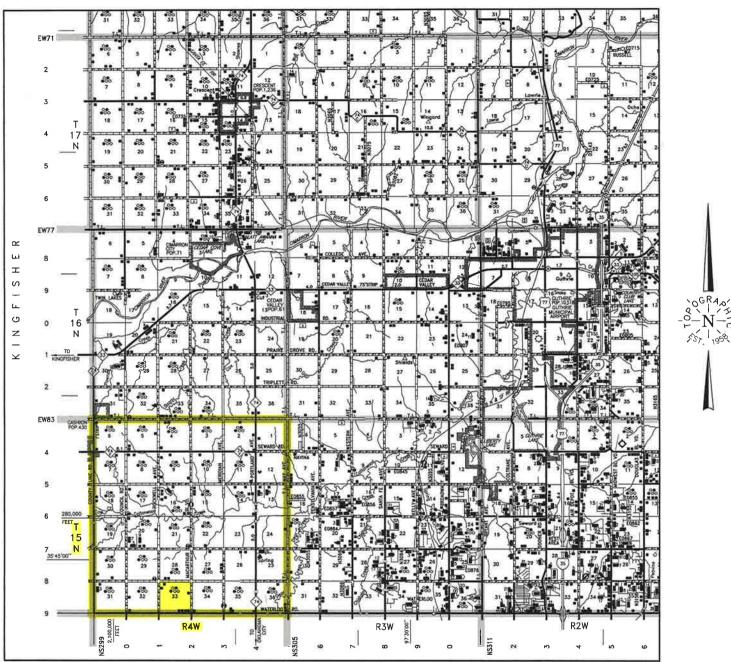
Dec. 04, 2018

557 1959

TOPOGRAPHIC LAND SURVEYORS OF OKLAHOMA

Surveying and Mapping for the Energy Industry 13800 Wireless Way, Okla. City, OK. 73134 www.topographic.com Telephone Numbers: Local (405) 843-4847 Toll Free (800) 654-3219

VICINITY MAP



Scale: 1'' = 3 Miles

OGRAR

-N-

-0

Sec. 33 Twp. 15N Rng. 4W IM

County LOGAN State OK

Operator REVOLUTION RESOURCES

