API NUMBER: 151 24555

Oil & Gas

Horizontal Hole

#### OKLAHOMA CORPORATION COMMISSION OIL & GAS CONSERVATION DIVISION P.O. BOX 52000 OKLAHOMA CITY, OK 73152-2000 (Rule 165:10-3-1)

Approval Date: 01/11/2019
Expiration Date: 07/11/2020

PERMIT TO DRILL

WELL LOCATION: Sec: 05 Twp: 27N Rge: 13W County: WOODS

SPOT LOCATION: SE SE SE SE FEET FROM QUARTER: FROM SOUTH FROM EAST SECTION LINES: 175 230

Lease Name: FRIEZE 8-27-13 Well No: 1H Well will be 175 feet from nearest unit or lease boundary.

Operator BCE-MACH LLC Telephone: 4052528151 OTC/OCC Number: 24174 0

**BCE-MACH LLC** 

14201 WIRELESS WAY STE 300

OKLAHOMA CITY, OK 73134-2512

EDWARD B. AND CHARLA D. FRIEZE LIVING TRUST 4709 OREGON TRAIL

AMARILLO TX 79109

Formation(s) (Permit Valid for Listed Formations Only):

Name Depth Name Depth MISSISSIPPI LIME 1 4194 6 2 7 3 8 4 9 5 10 134572 Spacing Orders: Location Exception Orders: Increased Density Orders:

Pending CD Numbers: 201900073 Special Orders:

201900074

Total Depth: 10600 Ground Elevation: 1347 **Surface Casing: 730** Depth to base of Treatable Water-Bearing FM: 680

Under Federal Jurisdiction: No Fresh Water Supply Well Drilled: No Surface Water used to Drill: Yes

PIT 1 INFORMATION Approved Method for disposal of Drilling Fluids:

Type of Pit System: CLOSED Closed System Means Steel Pits

Type of Mud System: WATER BASED
Chlorides Max: 25000 Average: 8000

Is depth to top of ground water greater than 10ft below base of pit? Y

Within 1 mile of municipal water well? N

Wellhead Protection Area? N

Pit is located in a Hydrologically Sensitive Area.

Category of Pit: C

Liner not required for Category: C

Pit Location is BED AQUIFER

Pit Location Formation: CEDAR HILLS

D. One time land application -- (REQUIRES PERMIT) PERMIT NO: 19-36084

H. CLOSED SYSTEM = STEEL PITS PER OPERATOR REQUEST

#### **HORIZONTAL HOLE 1**

Sec 08 Twp 27N Rge 13W County WOODS

Spot Location of End Point: S2 S2 SE SE
Feet From: SOUTH 1/4 Section Line: 150
Feet From: EAST 1/4 Section Line: 660

Depth of Deviation: 4791
Radius of Turn: 554
Direction: 185
Total Length: 4938

Measured Total Depth: 10600

True Vertical Depth: 5320

End Point Location from Lease,
Unit, or Property Line: 150

Address City, State, Zip

REX I. FRIEZE LIVING TRUST 1412 CONWAY ISLE CIRCLE ORLANDO, FL 73809

Notes:

Category Description

HYDRAULIC FRACTURING 1/8/2019 - G71 - OCC 165:10-3-10 REQUIRES:

1) PRIOR TO COMMENCEMENT OF HYDRAULIC FRACTURING OPERATIONS FOR HORIZONTAL WELLS, NOTICE GIVEN FIVE BUSINESS DAYS IN ADVANCE TO OFFSET OPERATORS WITH WELLS COMPLETED IN THE SAME COMMON SOURCE OF SUPPLY WITHIN 1/2 MILE;

2) WITH NOTICE ALSO GIVEN 48 HOURS IN ADVANCE OF HYDRAULIC FRACTURING ALL WELLS TO BOTH THE OCC CENTRAL OFFICE AND LOCAL DISTRICT OFFICES, USING THE "FRAC NOTICE FORM" FOUND AT THE FOLLOWING LINK:

OCCEWEB.COM/OG/OGFORMS.HTML; AND,

3) THE CHEMICAL DISCLOSURE OF HYDRAULIC FRACTURING INGREDIENTS FOR ALL WELLS

TO BE REPORTED TO FRACFOCUS WITHIN 60 DAYS AFTER THE CONCLUSION THE HYDRAULIC FRACTURING OPERATIONS, USING THE FOLLOWING LINK: FRACFOCUS.ORG

PENDING CD - 201900073 1/9/2019 - G58 - 8-27N-13W

X134572 MSSLM

1 WELL

NO OP. NAMED HEARING 1/28/2019

PENDING CD - 201900074 1/9/2019 - G58 - (E.O.) 8-27N-13W

X134572 MSSLM

COMPL. INT. NCT 150' FSL, NCT 150' FNL, NCT 330' FEL

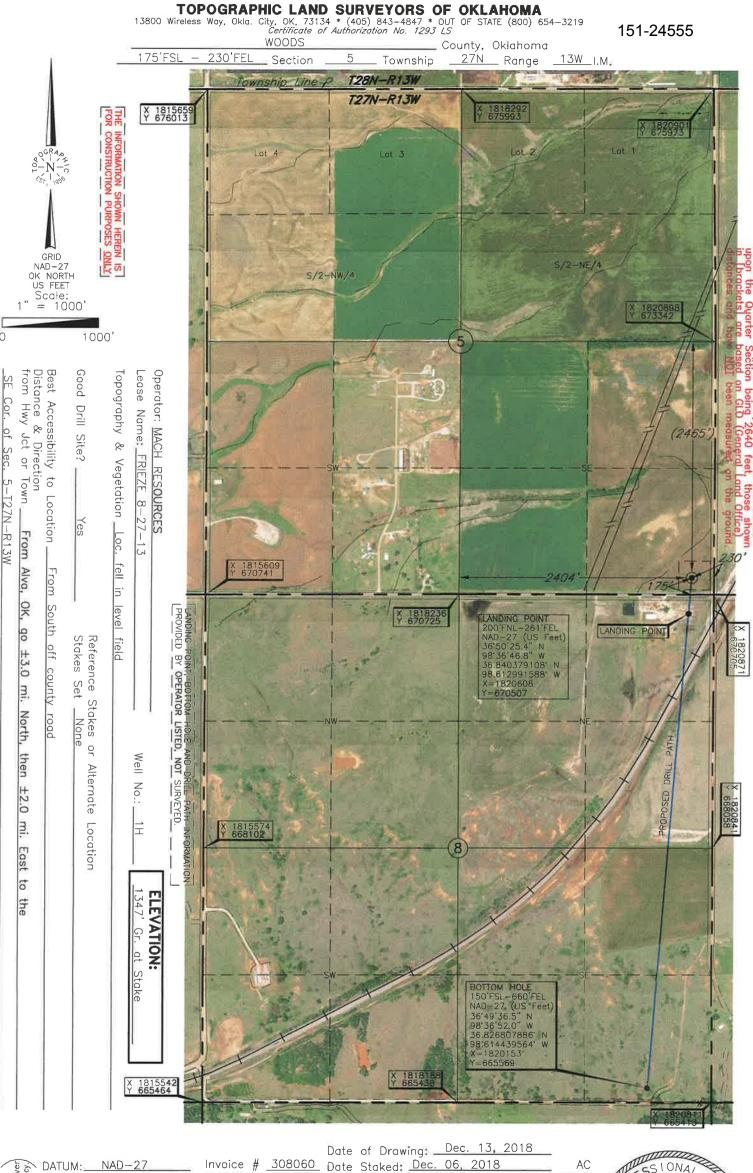
NO OP. NAMED

REC 1/11/2019 (MINMIER)

SPACING - 134572 1/9/2019 - G58 - (640) 8-27N-13W

**EXT OTHERS** 

EXT 58325/130449 MSSLM



NAD-27 was receiver accuracy. DATUM: 36°50'29.1"N LAT: LONG: 98°36'46.4"W LAT: 36.841408986° N LONG: 98.612881685° STATE PLANE COORDINATES: (US Feet) This increased to ±1 to OK NÔRTH ZONE:\_\_

1820642


670882

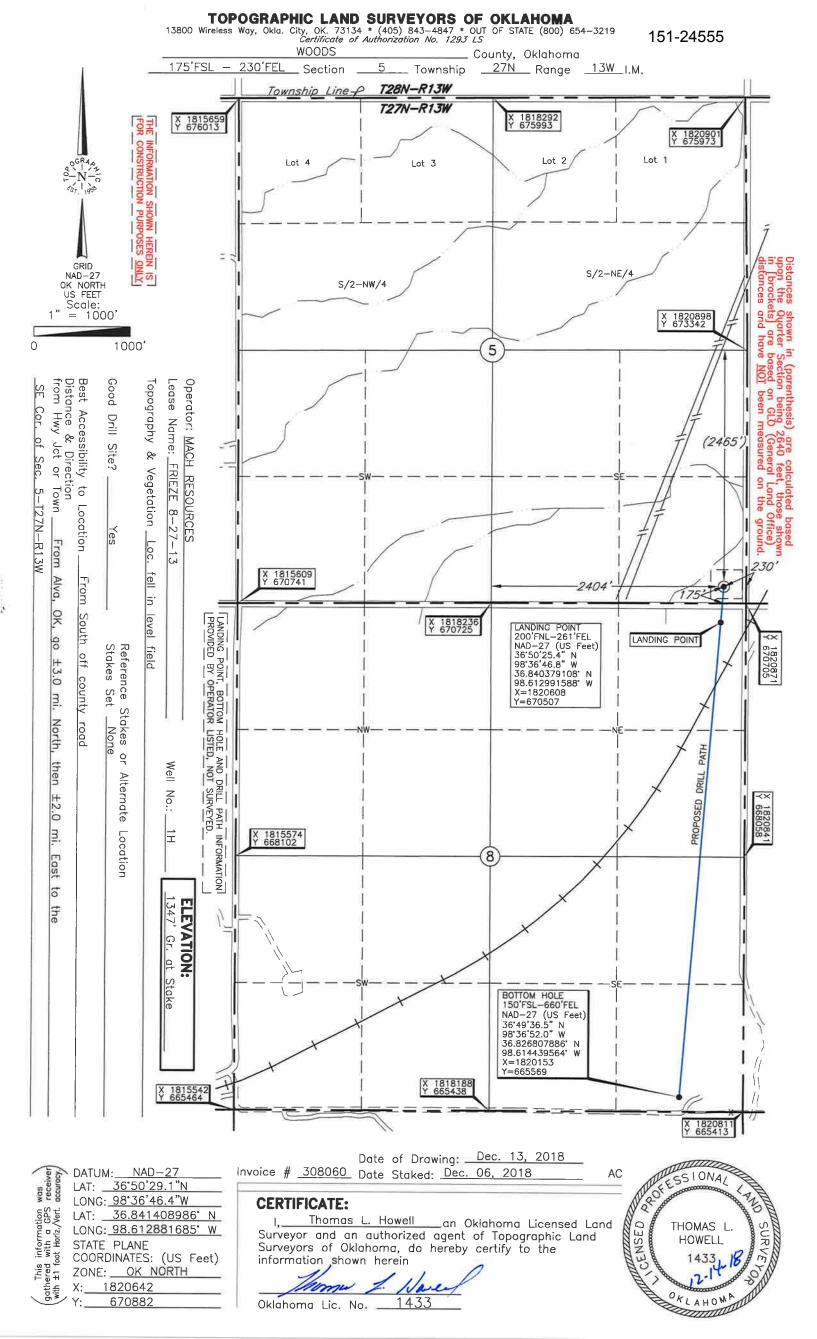
X:\_

**CERTIFICATE:** 

Thomas L. Howell an Oklahoma Licensed Land Surveyor and an authorized agent of Topographic Land Surveyors of Oklahoma, do hereby certify to the information shown herein

Oklahoma Lic. No.

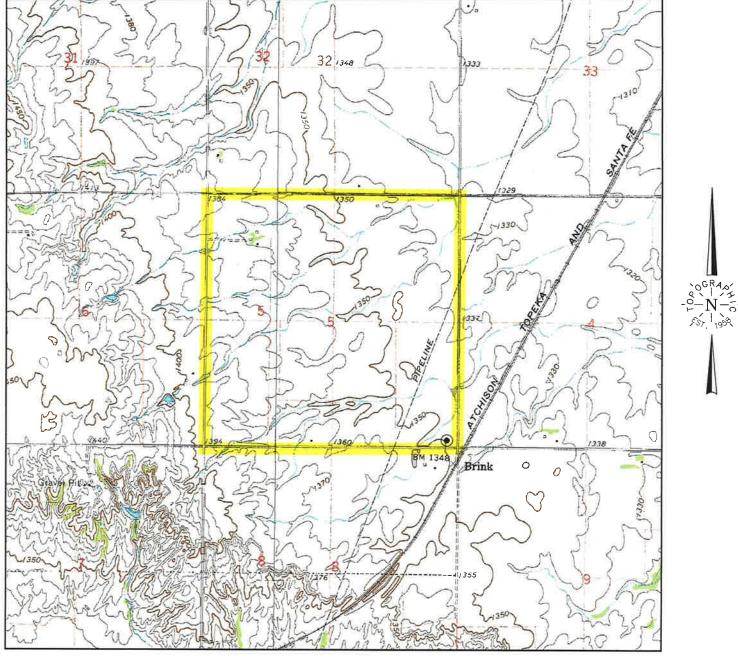




# TOPOGRAPHIC LAND SURVEYORS OF OKLAHOMA

Surveying and Mapping for the Energy Industry 13800 Wireless Way, Okla. City, OK. 73134 www.topographic.com Telephone Numbers: Local (405) 843-4847 Toll Free (800) 654-3219

### LOCATION & ELEVATION VERIFICATION MAP



 Sec.
 5
 Twp.
 27N
 Rng.
 13W
 IM

 County
 WOODS
 State
 OK

 Operator
 MACH RESOURCES

 Description
 175'FSL
 230'FEL

 Lease
 FRIEZE 8-27-13 1H

 Elevation
 1347' Gr. at Stake

Above Background Data from U.S.G.S. Topographic Map Scale: 1"=2000'

Contour Interval \_\_\_\_\_10'

When elevation is shown hereon it is the ground elevation of the location stake. Review this plat and inform us immediately of any possible discrepancy.

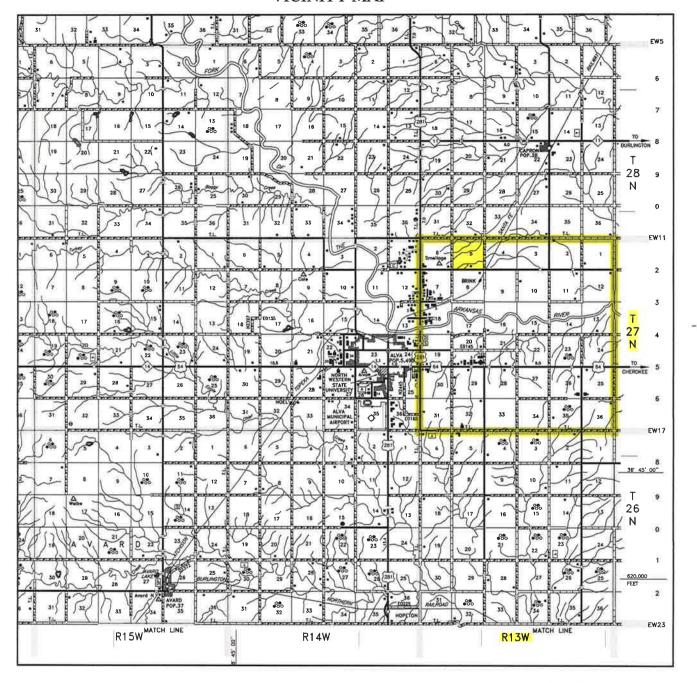


LAND SURVEYORS OF OKLAHOMA

## TOPOGRAPHIC LAND SURVEYORS OF OKLAHOMA

Surveying and Mapping for the Energy Industry 13800 Wireless Way, Okla. City, OK. 73134 www.topographic.com Telephone Numbers: Local (405) 843-4847 Toll Free (800) 654-3219

### VICINITY MAP



Scale: 1'' = 3 Miles

557 1950

 Sec.
 5
 Twp.
 27N
 Rng.
 13W
 IM

 County
 WOODS
 State
 OK

 Operator
 MACH RESOURCES



