API NUMBER: 051 24260

Oil & Gas

Horizontal Hole

OKLAHOMA CORPORATION COMMISSION **OIL & GAS CONSERVATION DIVISION** P.O. BOX 52000 **OKLAHOMA CITY, OK 73152-2000** (Rule 165:10-3-1)

Approval Date: 01/22/2018 07/22/2018 **Expiration Date**

PERMIT TO DRILL

WELL LOCATION: Sec: 27 Twp: 5N Rge: 6W County: GRADY

FEET FROM QUARTER: SPOT LOCATION: lsw FROM SOUTH WEST SE ll NE

SECTION LINES: 1721 2445

Lease Name: JEANNIE Well No: 4-27X34H Well will be 1721 feet from nearest unit or lease boundary.

GULFPORT MIDCON LLC Operator OTC/OCC Number: Telephone: 4052524600 24020 0 Name:

GULFPORT MIDCON LLC 3001 QUAIL SPRINGS PKWY

OKLAHOMA CITY. OK 73134-2640

CHARLES WILSON TRUST, KANE RUSSELL, CORD WILSON

Depth

9905 SOUTH MORGAN ROAD

Name

10

MUSTANG OK 73064

Formation(s) (Permit Valid for Listed Formations Only):

> Name Depth SYCAMORE 14617 6 2 WOODFORD 14967 7 HUNTON 15216 8 9

112036 Spacing Orders: Location Exception Orders: 669161 Increased Density Orders: 668987

1

3

Pending CD Numbers: 201704401

Total Depth: 21522 Ground Elevation: 1123 Surface Casing: 570 Depth to base of Treatable Water-Bearing FM: 320

Under Federal Jurisdiction: No Fresh Water Supply Well Drilled: No Surface Water used to Drill: Yes

PIT 1 INFORMATION

Type of Pit System: CLOSED Closed System Means Steel Pits

Type of Mud System: WATER BASED

Chlorides Max: 5000 Average: 3000

Is depth to top of ground water greater than 10ft below base of pit? Y

Within 1 mile of municipal water well?

Wellhead Protection Area?

located in a Hydrologically Sensitive Area.

Category of Pit: C

Liner not required for Category: C

Pit Location is ALLUVIAL

Pit Location Formation: ALLUVIUM Approved Method for disposal of Drilling Fluids:

Special Orders:

D. One time land application -- (REQUIRES PERMIT) PERMIT NO: 18-33694

H. SEE MEMO

PIT 2 INFORMATION

Type of Pit System: CLOSED Closed System Means Steel Pits

Type of Mud System: OIL BASED
Chlorides Max: 300000 Average: 200000

Is depth to top of ground water greater than 10ft below base of pit? Y

Within 1 mile of municipal water well? N
Wellhead Protection Area? N

Pit is located in a Hydrologically Sensitive Area.

Category of Pit: C

Liner not required for Category: C

Pit Location is ALLUVIAL

Pit Location Formation: ALLUVIUM

HORIZONTAL HOLE 1

Sec 34 Twp 5N Rge 6W County **GRADY** Spot Location of End Point: S2 SE SE SW Feet From: SOUTH 1/4 Section Line: 25 Feet From: WEST 1/4 Section Line: 2310

Depth of Deviation: 14515 Radius of Turn: 382 Direction: 185

Total Length: 6407

Measured Total Depth: 21522
True Vertical Depth: 15216
End Point Location from Lease,
Unit, or Property Line: 25

Notes:

Category Description

HYDRAULIC FRACTURING 1/19/2018 - G71 - OCC 165:10-3-10 REQUIRES:

1) PRIOR TO COMMENCEMENT OF HYDRAULIC FRACTURING OPERATIONS FOR HORIZONTAL WELLS, NOTICE GIVEN FIVE BUSINESS DAYS IN ADVANCE TO OFFSET OPERATORS WITH WELLS COMPLETED IN THE SAME COMMON SOURCE OF SUPPLY WITHIN 1/2 MILE:

2) WITH NOTICE ALSO GIVEN 48 HOURS IN ADVANCE OF HYDRAULIC FRACTURING ALL WELLS TO BOTH THE OCC CENTRAL OFFICE AND LOCAL DISTRICT OFFICES, USING THE "FRAC NOTICE FORM" FOUND AT THE FOLLOWING LINK:

OCCEWEB.COM/OG/OGFORMS.HTML; AND,

3) THE CHEMICAL DISCLOSURE OF HYDRAULIC FRACTURING INGREDIENTS FOR ALL WELLS

TO BE REPORTED TO FRACFOCUS WITHIN 60 DAYS AFTER THE CONCLUSION THE

HYDRAULIC FRACTURING OPERATIONS, USING THE FOLLOWING LINK: FRACFOCUS.ORG

INCREASED DENSITY - 668987 1/22/2018 - G58 - (I.O.) 34-5N-6W

X456941 WDFD

4 WELLS

GULFPORT MIDCON, LLC

10/11/2017

LOCATION EXCEPTION – 669161 1/22/2018 - G58 - (I.O.) 27 & 34-5N-6W

X112036 SCMR (27 & 34-5N-6W) X446322 WDFD, HNTN (27-5N-6W) X456941 WDFD (34-5N-6W) X356151 HNTN (34-5N-6W)

COMPL. INT. (27-5N-6W) NCT 2640' FNL, NCT 0' FSL, NCT 2000' FWL COMPL. INT. (34-5N-6W) NCT 0' FNL, NCT 150' FSL, NCT 2000' FWL

10/18/2017

This permit does not address the right of entry or settlement of surface damages. The duration of this permit is SIX MONTHS, except as otherwise provided by Rule 165: 10-3-1. Rule 165: 10-3-4 (c) (7) (e) - The Operator shall give 24 Hours notice by telephone to the appropriate District Office of the Conservation Division as to when Surface Casing will be run.

051 24260 JEANNIE 4-27X34H

Category Description

MEMO 1/19/2018 - G71 - PITS 1 & 2 - CLOSED SYSTEM=STEEL PITS PER OPERATOR REQUEST, PIT 2 -

OBM RETURNED TO VENDOR, CUTTINGS PERMITTED PER DISTRICT

PENDING CD – 201704401 1/22/2018 - G58 - (I.O.) 27-5N-6W

X446322 WDFD 4 WELLS NO OP. NAMED

REC 8/22/2017 (P. PORTER)

SPACING - 112036 1/22/2018 - G58 - (640) 27 & 34-5N-6W & 4-4N-6W

EXT. 94778 SCMR, OTHER

SPACING - 356151 1/22/2018 - G58 - (640) 34-5N-6W

EXT 340020 HNTN

SPACING - 446322 1/22/2018 - G58 - (640) 27-5N-6W

EXT OTHERS

EST WDFD, HNTN, OTHERS

SPACING - 456941 1/22/2018 - G58 - (640) 34-5N-6W

EXT OTHERS EST OTHERS

EXT 440798 WDFD, OTHERS

SPACING - 669358 1/22/2018 - G58 - EST MULTIUNIT HORIZONTAL WELL

(I.O.) 27 & 34-5N-6W

X112036 SCMR, X446322 WDFD, HNTN (27-5N-6W)

X112036 SCMR, X456941 WDFD, X356151 HNTN (34-5N-6W)

(SCMR AND HNTN ARE ASSOCIATED COMMON SOURCE OF SUPPLY TO WDFD)

33% 27-5N-6W 67% 34-5N-6W

GULFPORT MIDCON, LLC

10/24/2017



S.H.L. Sec. 27-5N-6W I.M. B.H.L. Sec. 34-5N-6W I.M.

Operator: GULFPORT MIDCON, LLC

051-24260 Lease Name and No. : JEANNIE #4-27X34H

Footage: 1721' FSL - 2445' FWL GR. ELEVATION: 1123' Good Site? YES

Section: 27 Township: 5N Range: 6W I.M.

State of Oklahoma County: Grady

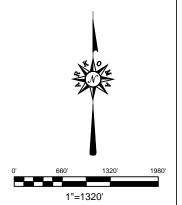
Alternate Loc.: N/A

Terrain at Loc.: Location fell in open pasture, slopes down on West side.

Accessibility: From the North.

X:2051312 Y:564365

Directions: From the intersection of "Main Street" and "Highway 19" in Alex, OK, go1.0 mile West on HWY 19, go 2.3 miles South on "South Lake Rd.", go 1.0 mile West on "CR 1470", then 0.6 mile South "Cedar Hill Rd." to the existing Gulfport Midcon lease road



GPS DATUM NAD - 27 **OK SOUTH ZONE**

Surface Hole Loc.:

X:2056596

CEDAR HILL RD.

Lat: 34.87426955 Lon: -97.82075971 X: 2053763 Y: 560816 Landing Point: Lat: 34.87266034 Lon: -97.82120601 X: 2053630 Y: 560230 Bottom Hole Loc.:

Lat: 34.85505584 Lon: -97.82119786 X: 2053644

Y: 553823

X:2051323 Y:559082 X:2056605 **/:559109** 34

Please note that this location was staked on the ground under the supervision of a Licensed Professional Land Surveyor, but the accuracy of this survey is not guaranteed. Please contact Arkoma Surveying and Mapping promptly if any inconsistency is determined. GPS data is observed from RTK - GPS. NOTE: X and Y data shown hereon for Section Corners may NOT and further, does NOT

survey and plat by,

X:2051334 Y:553790

y be assumed from a Government Survey Plat or assumed at a proportionate distance from opposing section , and may not have been measured on-the-ground, and further, does not represent a true boundary survey.

may

distances

Quarter Section distance corners, or occupation

Arkoma Surveying and Mapping, PLLC

P.O. Box 238 Wilburton, OK 74578 Ph. 918-465-5711 Fax 918-465-5030 Certificate of Authorization No. 5348

Expires June 30, 2018 Invoice #6642-A-B

Date Staked: 10/04/16 Date Drawn: 10/06/16 By: H.S. By: C.S.

Certification:

This is to certify that this Well Location Plat represents the results of a survey made on the ground performed under the supervision of the undersigned.

6/07/17 LANCE G. MATHIS OK LPLS 1664

LANCE G. **MATHIS** 1664 OKLAHOMA · CAHUM'

X:2056608 Y:553808



Operator: GULFPORT MIDCON, LLC Lease Name and No. : JEANNIE #4-27X34H

Footage: 1721' FSL - 2445' FWL GR. ELEVATION: 1123' Good Site? YES

Section: 27 Township: 5N Range: 6W I.M.

State of Oklahoma County: Grady

Alternate Loc.: N/A

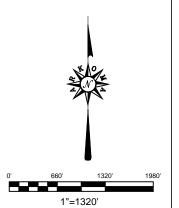
Terrain at Loc.: Location fell in open pasture, slopes down on West side.

2642

Accessibility: From the North.

X:2051312 Y:564365

Directions: From the intersection of "Main Street" and "Highway 19" in Alex, OK, go1.0 mile West on HWY 19, go 2.3 miles South on "South Lake Rd.", go 1.0 mile West on "CR 1470", then 0.6 mile South "Cedar Hill Rd." to the existing Gulfport Midcon lease road



S.H.L. Sec. 27-5N-6W I.M.

34-5N-6W I.M.

B.H.L. Sec.

X:2056596

GPS DATUM NAD - 27 **OK SOUTH ZONE**

Surface Hole Loc.: Lat: 34.87426955 Lon: -97.82075971 X: 2053763 Y: 560816

Landing Point: Lat: 34.87266034 Lon: -97.82120601 X: 2053630 Y: 560230

Bottom Hole Loc.: Lat: 34.85505584 Lon: -97.82119786 X: 2053644

Y: 553823

2641 CEDAR HILL RD. 27 () OLE LOC 145' FWL X:2051323 Y:559082 X:2056605 ·559109 0 S00°07'E (Grid Br NAD 27) 34 X:2056608 Y:553808 X:2051334

Please note that this location was staked on the ground under the supervision of a Licensed Professional Land Surveyor, but the accuracy of this survey is not guaranteed. Please contact Arkoma Surveying and Mapping promptly if any inconsistency is determined. GPS data is observed from RTK - GPS. NOTE: X and Y data shown hereon for Section Corners may NOT and further, does NOT

survey and plat by,

Y:553790

y be assumed from a Government Survey Plat or assumed at a proportionate distance from opposing section , and may not have been measured on-the-ground, and further, does not represent a true boundary survey.

may

distances

Section Quarter Sectornors, or o

Arkoma Surveying and Mapping, PLLC

P.O. Box 238 Wilburton, OK 74578 Ph. 918-465-5711 Fax 918-465-5030 Certificate of Authorization No. 5348

Expires June 30, 2018 Invoice #6642-A-B

Date Staked: 10/04/16 Date Drawn: 10/06/16 By: H.S. By: C.S.

Certification:

This is to certify that this Well Location Plat represents the results of a survey made on the ground performed under the supervision of the undersigned.

6/07/17 LANCE G. MATHIS OK LPLS 1664

LANCE G. **MATHIS** 1664 OKLAHOMA AHOMP



S.H.L. Sec. 27-5N-6W I.M. B.H.L. Sec. 34-5N-6W I.M.

Operator: GULFPORT MIDCON, LLC Lease Name and No. : JEANNIE #4-27X34H

Footage: 1721' FSL - 2445' FWL GR. ELEVATION: 1123' Good Site? YES

Section: 27 Township: 5N Range: 6W I.M.

County: Grady State of Oklahoma

Alternate Loc.: N/A

Terrain at Loc. : Location fell in open pasture, slopes down on West side.

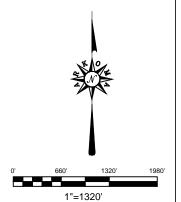
Accessibility: From the North.

X:2051312 Y:564365

Directions: From the intersection of "Main Street" and "Highway 19" in Alex, OK, go1.0 mile West on HWY 19, go 2.3 miles South on "South Lake Rd.", go 1.0 mile West on "CR 1470", then 0.6 mile South "Cedar Hill Rd." to the existing Gulfport Midcon lease road

27

entrance.



GPS DATUM NAD - 27 OK SOUTH ZONE

X:2056596

CEDAR HILL

RB

ZONEX

Surface Hole Loc.: Lat: 34.87426955 Lon: -97.82075971 X: 2053763 Y: 560816 Landing Point:

Landing Point: Lat: 34.87266034 Lon: -97.82120601 X: 2053630 Y: 560230

Bottom Hole Loc.: Lat: 34.85505584 Lon: -97.82119786 X: 2053644

Please note that this location was staked on the ground under the supervision of a Licensed Professional Land Surveyor, but the accuracy of this survey is not guaranteed. Please contact Arkoma Surveying and Mapping promptly if any inconsistency is determined. GPS data is observed from RTK - GPS.

NOTE: X and Y data shown hereon for Section Corners may NOT

and further, does NOT

X: 2053644 Y: 553823

ZONE X

X:2051323
Y:559062

NW

NO. 13

ZONE X

X:2056605
Y:559109

survey and plat by,

X:2051334 Y:553790

y be assumed from a Government Survey Plat or assumed at a proportionate distance from opposing section , and may not have been measured on-the-ground, and further, does not represent a true boundary survey.

may

distances

Quarter Section corners, or occu

Arkoma Surveying and Mapping, PLLC

P.O. Box 238 Wilburton, OK 74578 Ph. 918-465-5711 Fax 918-465-5030 Certificate of Authorization No. 5348

Expires June 30, 2018 Invoice #6642-A-B

Date Staked: 10/04/16 By: H.S. Date Drawn: 10/06/16 By: C.S.

Certification:

This is to certify that this Well Location Plat represents the results of a survey made on the ground performed under the supervision of the undersigned.

LANCE G. MATHIS OK LPLS 1664

X:2056608 Y:553808

