API NUMBER: 093 25152

OKLAHOMA CITY.

is located in a Hydrologically Sensitive Area.

Category of Pit: C

Liner not required for Category: C Pit Location is BED AQUIFER Pit Location Formation: TERRACE

Oil & Gas

Horizontal Hole

OKLAHOMA CORPORATION COMMISSION OIL & GAS CONSERVATION DIVISION P.O. BOX 52000 **OKLAHOMA CITY, OK 73152-2000** (Rule 165:10-3-1)

Approval Date: 08/08/2018 02/08/2019 Expiration Date:

210 feet from nearest unit or lease boundary.

22281 0

OTC/OCC Number:

					PERMIT TO	DRILL
	WELL LOCATION: Se		ge: 12W C E FEET FROM QUAR SECTION LINES:	ounty: MAJC	DR SOUTH FROM 210	м EAST 470
	Lease Name: POT	TER 2112		Well No:	1-35H	
Operator SANDRIDGE EXPLORATION & PRODUCTION LLC Name:			С	Telephone:	4054295610	
		SANDRIDGE EXPLORATION & PRODUCTION LLC				JAN
	123 ROBERT	S KERR AVE STE 1	702			

OK

73102-6406

JAMES B. & PAMELA A. FAST

52723 S. CR 255

FAIRVIEW OK 73737

Formation(s) (Permit Valid for Listed Formations Only): Name Depth Name Depth MISSISSIPPIAN 7711 1 6 2 7 3 8 4 9 5 10 Spacing Orders: Location Exception Orders: Increased Density Orders: No Spacing Pending CD Numbers: 201805380 Special Orders: 201805382 Total Depth: 12376 Ground Elevation: 1294 Surface Casing: 1500 Depth to base of Treatable Water-Bearing FM: 480 Under Federal Jurisdiction: No Fresh Water Supply Well Drilled: No Surface Water used to Drill: Yes Approved Method for disposal of Drilling Fluids: PIT 1 INFORMATION Type of Pit System: CLOSED Closed System Means Steel Pits Type of Mud System: WATER BASED D. One time land application -- (REQUIRES PERMIT) H. CLOSED SYSTEM=STEEL PITS PER OPERATOR REQUEST Chlorides Max: 10000 Average: 5000 Is depth to top of ground water greater than 10ft below base of pit? Y Within 1 mile of municipal water well? N Wellhead Protection Area?

PERMIT NO: 18-34845

HORIZONTAL HOLE 1

MAJOR Sec 35 Twp 21N Rge 12W County Spot Location of End Point: N2 N2 NI\// NI\// Feet From: NORTH 1/4 Section Line: 150 Feet From: WEST 1/4 Section Line: 660

Depth of Deviation: 7358
Radius of Turn: 382
Direction: 25

Total Length: 4417

Measured Total Depth: 12376

True Vertical Depth: 7736

End Point Location from Lease,
Unit, or Property Line: 150

Notes:

Category Description

DEEP SURFACE CASING 7/11/2018 - G71 - APPROVED; NOTIFY OCC FIELD INSPECTOR IMMEDIATELY OF ANY LOSS OF

CIRCULATION OR FAILURE TO CIRCULATE CEMENT TO SURFACE ON ANY CONDUCTOR OR

SURFACE CASING

HYDRAULIC FRACTURING 7/11/2018 - G71 - OCC 165:10-3-10 REQUIRES:

1) PRIOR TO COMMENCEMENT OF HYDRAULIC FRACTURING OPERATIONS FOR HORIZONTAL WELLS, NOTICE GIVEN FIVE BUSINESS DAYS IN ADVANCE TO OFFSET OPERATORS WITH

WELLS COMPLETED IN THE SAME COMMON SOURCE OF SUPPLY WITHIN 1/2 MILE;

2) WITH NOTICE ALSO GIVEN 48 HOURS IN ADVANCE OF HYDRAULIC FRACTURING ALL WELLS TO BOTH THE OCC CENTRAL OFFICE AND LOCAL DISTRICT OFFICES, USING THE

"FRAC NOTICE FORM" FOUND AT THE FOLLOWING LINK:

OCCEWEB.COM/OG/OGFORMS.HTML; AND,

3) THE CHEMICAL DISCLOSURE OF HYDRAULIC FRACTURING INGREDIENTS FOR ALL WELLS

TO BE REPORTED TO FRACFOCUS WITHIN 60 DAYS AFTER THE CONCLUSION THE

HYDRAULIC FRACTURING OPERATIONS, USING THE FOLLOWING LINK: FRACFOCUS.ORG

PENDING CD - 201805380 7/25/2018 - G57 - (640)(HOR) 35-21N-12W

VAC 242884 UNCCR

EST MSSP

POE TO BHL NLT 660' FB (COEXIST W/ SP. 242884 MSSLM) REC 8-7-2018 (FOREMAN)

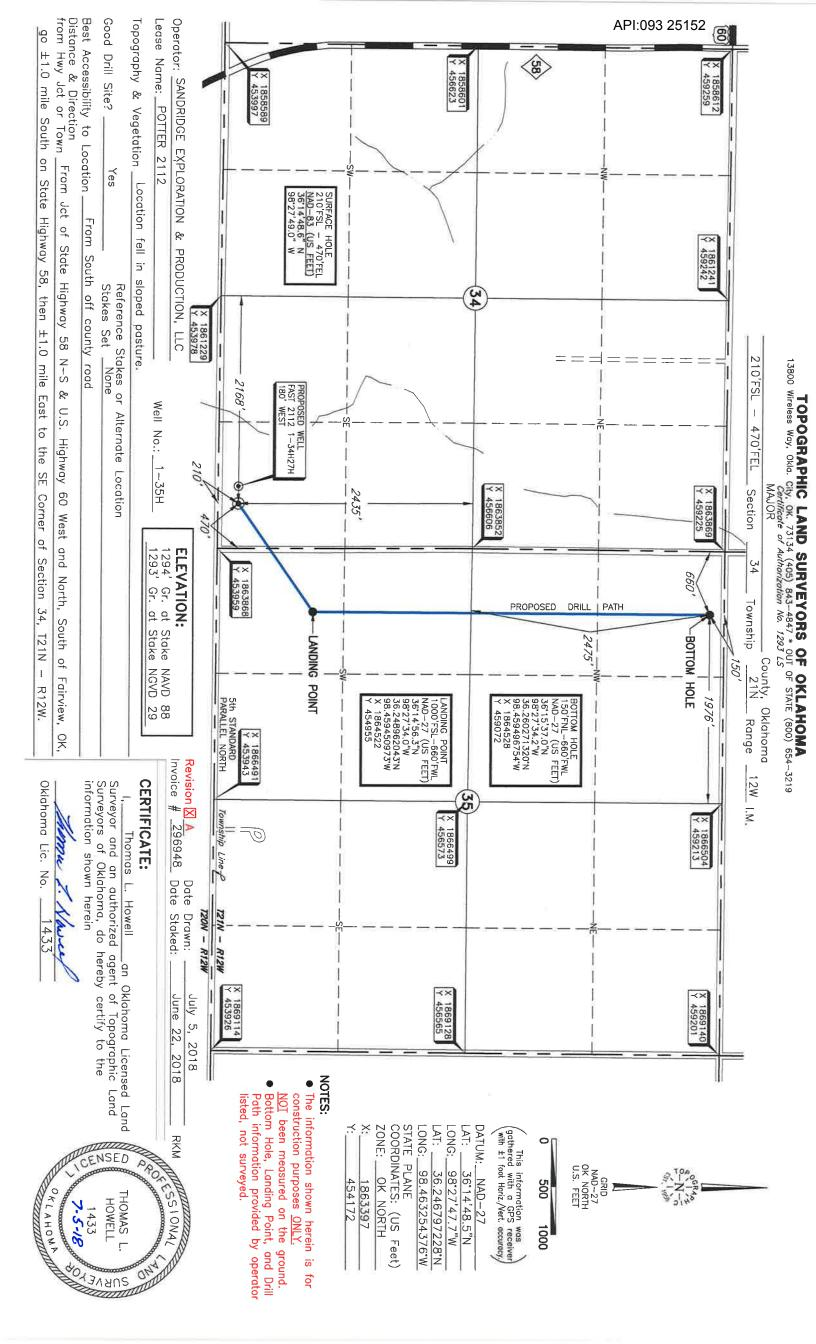
PENDING CD - 201805382 7/25/2018 - G57 - 35-21N-12W

X201805380 MSSP

COMPL. INT. NCT 150' FSL, NCT 150' FNL, NCT 330' FWL

NO OP. NAMED

REC 8-7-2018 (FOREMAN)

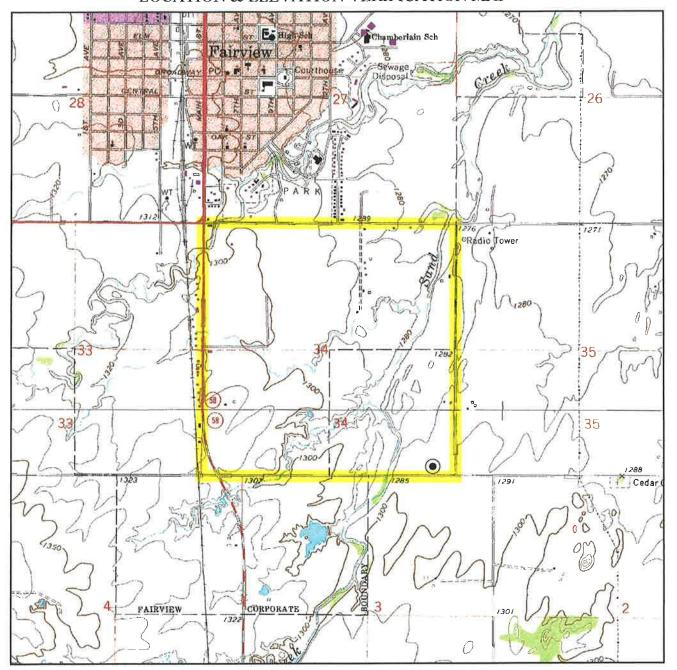


Good Drill Site? from Hwy Jct or Town. Best Accessibility to Location Distance & Direction Lease Name: POTTER 2112 Operator: SANDRIDGE EXPLORATION & PRODUCTION, LLC Topography & Vegetation Location go ±1.0 mile South on State Highway 58, then ±1.0 mile East to the SE Corner of Section 34, \$ From Jct of State Highway 58 N-S & U.S. Highway 60 West and North, South of Fairview, Yes From South off county road fell in sloped pasture. Stakes Set Reference Stakes or Alternate Location Stakes Set None Y 453978 210'FSL TOPOGRAPHIC LAND SURVEYORS OF OKLAHOMA
13800 Wireless Way, Okla. City, OK. 73134 (405) 843-4847 * OUT OF STATE (800) 654-3219
Certificate of Authorization No. 1293 LS Well No.: 1-35H — 470'FEL MAJOR Section 470 **ELEVATION:** 1294' Gr. at Stake NAVD 1293' Gr. at Stake NGVD 34 × 1863868 Y 453958 PROPOSED BOTTOM HO T21N -LANDING POINT County, Oklahoma 21N Range R12W. 88 29 Range 2 12W CERTIFICATE: Oklahoma Lic. No. Surveyor and an authorized agent of Topographic Land Surveyors of Oklahoma, do hereby certify to the information shown herein _ Mome I. Nauce Thomas L. Howell 120N - R12H 1433 _an Oklahoma Licensed Land June 22, 2018 July 5, 2018 NOTES: The information shown herein is for Bottom Hole, Landing Point, and Drill listed, not surveyed Path information provided by operator construction purposes ONLY NOI been measured on the ground. COORDINATES: (US Feet)
ZONE: OK NORTH STATE PLANE DATUM: NAD-27 LONG: LONG:_ LAT: _ This information was gathered with a GPS receiver with ±1 foot Horiz./Vert. accuracy. RKM ARCH SSIONAL CENSED GRID NAD-27 OK NORTH U.S. FEET 98.463254376°W 5 TOROGRA 36.246797228°N 98°27'47.7"W 36.14,48.5"N 500 454172 1863397 OKLAHONA THOMAS L. HOWELL 1433 SURVEYOR

TOPOGRAPHIC LAND SURVEYORS OF OKLAHOMA

Surveying and Mapping for the Energy Industry
13800 Wireless Way, Oklahoma City, OK 73134 www.topographic.com
Telephone Numbers: Local (405) 843-4847 Toll Free (800) 654-3219

LOCATION & ELEVATION VERIFICATION MAP



 Sec.
 34
 Twp.
 21N
 Rng.
 12W
 IM

 County
 MAJOR
 State
 OK

Operator SANDRIDGE EXPLORATION & PRODUCTION, LLC

Description 210'FSL - 470'FEL

 Lease
 POTTER 2112 1-35H

 1294' Gr. at Stake NAVD 88

 Elevation
 1293' Gr. at Stake NGVD 29

Above Background Data from U.S.G.S. Topographic Map Scale: 1"=2000'

Contour Interval _____10'

When elevation is shown hereon it is the ground elevation of the location stake.

Review this plat and inform us immediately of

Review this plat and inform us immediately of any possible discrepancy.

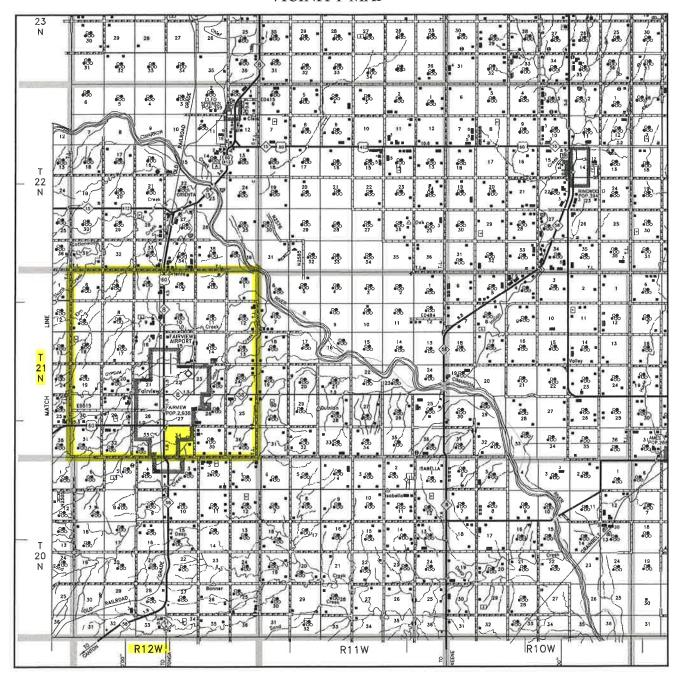


LAND SURVEYORS OF OKLAHOMA

TOPOGRAPHIC LAND SURVEYORS OF OKLAHOMA

Surveying and Mapping for the Energy Industry
13800 Wireless Way, Oklahoma City, OK 73134 www.topographic.com
Telephone Numbers: Local (405) 843-4847 Toll Free (800) 654-3219

VICINITY MAP



Scale: 1'' = 3 Miles

 Sec.
 34
 Twp.
 21N
 Rng.
 12W
 IM

 County
 MAJOR
 State
 OK

TOPOGRAPHIC
LOYALTY INNOVATION LEGACY
LAND SURVEYORS OF OKLAHOMA

Operator SANDRIDGE EXPLORATION & PRODUCTION, LLC

