PI NUMBER: 045 23774 izontal Hole Oil & Gas	OIL & GAS CO P.(OKLAHOM	RPORATION COMMISSIO DNSERVATION DIVISION D. BOX 52000 A CITY, OK 73152-2000 Ile 165:10-3-1)	Approval Date: 11/05/2018 Expiration Date: 05/05/2020
	PEI	RMIT TO DRILL	
WELL LOCATION: Sec: 32 Twp: 18N Rge:			
	FEET FROM QUARTER: FROM NOR SECTION LINES:		
	182	1600	
Lease Name: JOHNSON TRUST 32	Well No: 4H		Well will be 182 feet from nearest unit or lease boundary.
Operator EOG RESOURCES INC Name:	Т	elephone: 4052463212	OTC/OCC Number: 16231 0
EOG RESOURCES INC			
3817 NW EXPRESSWAY			ND SALLY JAREE WAYLAND
OKLAHOMA CITY, OK	73112-1483	182375 EAS	ST COUNTY ROAD 57
		GAGE	OK 73843-
2 3 4 5		7 8 9 10	
Spacing Orders: 604003	Location Exception Orde	rs: 674440	Increased Density Orders: 673879
Pending CD Numbers:			Special Orders:
Total Depth: 14600 Ground Elevation:	2364 Surface Cas	ing: 1500	Depth to base of Treatable Water-Bearing FM: 570
Under Federal Jurisdiction: No	Fresh Water Supp	bly Well Drilled: No	Surface Water used to Drill: Yes
PIT 1 INFORMATION		Approved Method for dis	posal of Drilling Fluids:
Type of Pit System: CLOSED Closed System Mear Type of Mud System: WATER BASED	ns Steel Pits		
Chlorides Max: 100000 Average: 5000		E. Haul to Commercial	pit facility: Sec. 34 Twn. 14N Rng. 24W Cnty. 129 Order No: 563353
Is depth to top of ground water greater than 10ft below Within 1 mile of municipal water well? N	base of pit? Y	H. SEE MEMO	
Wellhead Protection Area? N			
Wellhead Protection Area? N Pit is located in a Hydrologically Sensitive Area	ι.		
Wellhead Protection Area? N Pit is located in a Hydrologically Sensitive Area Category of Pit: C	ι.		
Wellhead Protection Area? N Pit is located in a Hydrologically Sensitive Area			

PIT 2 INFORMATION Type of Pit System: CLOSED Closed System Means Steel Pits Type of Mud System: OIL BASED Chlorides Max: 300000 Average: 100000 Is depth to top of ground water greater than 10ft below base of pit? Y Within 1 mile of municipal water well? N Wellhead Protection Area? N Pit is located in a Hydrologically Sensitive Area. Category of Pit: C Liner not required for Category: C

Pit Location is BED AQUIFER Pit Location Formation: CLOUD CHIEF

HORIZONTAL HOLE 1

Sec 32 Twp 18N Rge 24W County ELLIS Spot Location of End Point: SE SW SW SE Feet From: SOUTH 1/4 Section Line: 165 Feet From: EAST 1/4 Section Line: 2170 Depth of Deviation: 9100 Radius of Turn: 317 Direction: 185 Total Length: 5002 Measured Total Depth: 14600 True Vertical Depth: 9581 End Point Location from Lease, Unit, or Property Line: 165

Notes:	
Category	Description
DEEP SURFACE CASING	10/19/2018 - GA8 - APPROVED; NOTIFY OCC FIELD INSPECTOR IMMEDIATELY FOR ANY LOSS OF CIRCULATION OR FAILURE TO CIRCULATE CEMENT TO SURFACE ON CONDUCTOR OR SURFACE CASING
HYDRAULIC FRACTURING	10/19/2018 - GA8 - OCC 165:10-3-10 REQUIRES:
	1) PRIOR TO COMMENCEMENT OF HYDRAULIC FRACTURING OPERATIONS FOR HORIZONTAL WELLS, NOTICE GIVEN FIVE BUSINESS DAYS IN ADVANCE TO OFFSET OPERATORS WITH WELLS COMPLETED IN THE SAME COMMON SOURCE OF SUPPLY WITHIN 1/2 MILE;
	2) WITH NOTICE ALSO GIVEN 48 HOURS IN ADVANCE OF HYDRAULIC FRACTURING ALL WELLS TO BOTH THE OCC CENTRAL OFFICE AND LOCAL DISTRICT OFFICES, USING THE "FRAC NOTICE FORM" FOUND AT THE FOLLOWING LINK: OCCEWEB.COM/OG/OGFORMS.HTML; AND,
	3) THE CHEMICAL DISCLOSURE OF HYDRAULIC FRACTURING INGREDIENTS FOR ALL WELLS TO BE REPORTED TO FRACFOCUS WITHIN 60 DAYS AFTER THE CONCLUSION THE HYDRAULIC FRACTURING OPERATIONS, USING THE FOLLOWING LINK: FRACFOCUS.ORG
INCREASED DENSITY - 673879	11/5/2018 - G58 - 32-18N-24W X604003 MRMN 2 WELLS EOG RESOURCES, INC. 2/23/2018
LOCATION EXCEPTION - 674440	11/5/2018 - G58 - (I.O.) 32-18N-24W X604003 MRMN COMPL. INT. NCT 165' FNL, NCT 165' FSL, NCT 2170' FEL EOG RESOURCES, INC. 3/8/2018

045 23774 JOHNSON TRUST 32 4H


MEMO

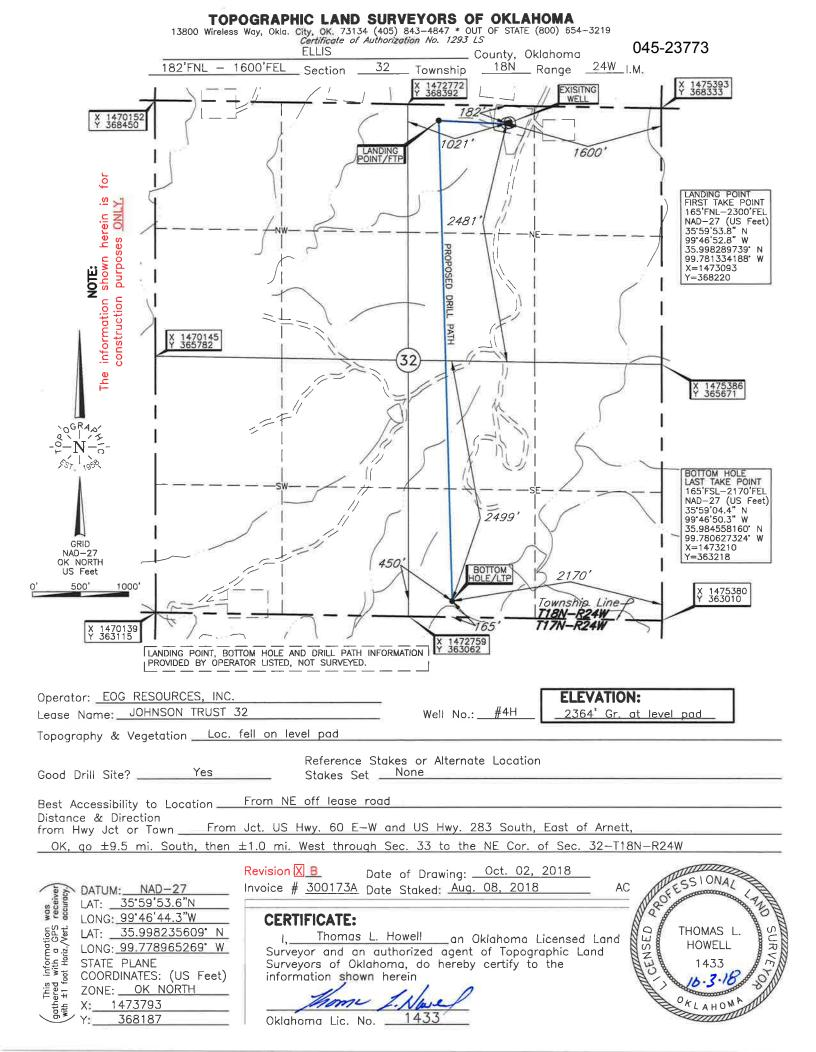
Description

10/19/2018 - GA8 - PIT 1 & 2 - CLOSED SYSTEM=STEEL PITS PER OPERATOR REQUEST; PIT 2 - OBM TO VENDOR, OBM CUTTINGS PER DISTRICT

SPACING - 604003

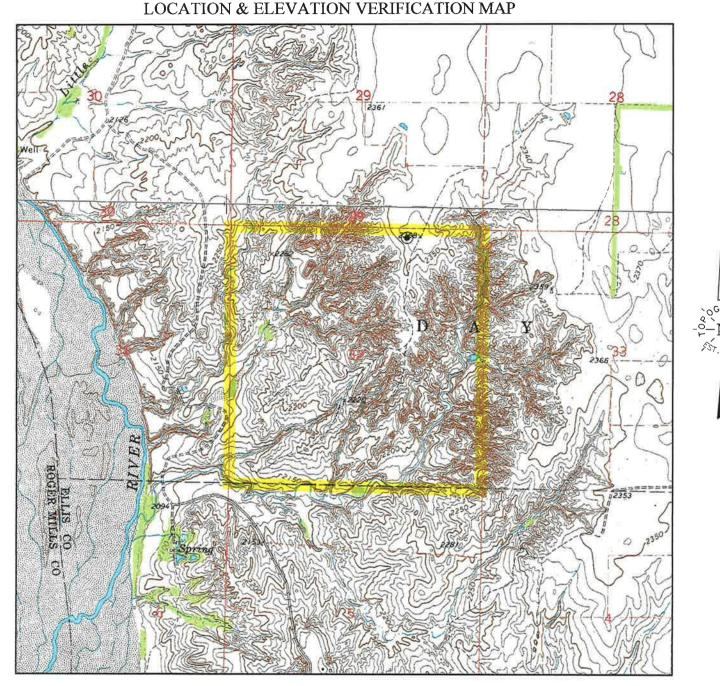
11/5/2018 - G58 - (640)(HOR) 32-18N-24W EXT 588987/600333 MRMN POE TO BHL NCT 660' FB





TOPOGRAPHIC LAND SURVEYORS OF OKLAHOMA

Surveying and Mapping for the Energy Industry 13800 Wireless Way, Okla. City, OK. 73134 www.topographic.com Telephone Numbers: Local (405) 843-4847 Toll Free (800) 654-3219



Sec. 32 Twp. 18N Rng. 24W IM

County____ELLIS____OK____

Operator _____EOG_RESOURCES, INC.

Description 182'FNL - 1600'FEL

Lease JOHNSON TRUST 32 #4H

Elevation 2364' Gr. at level pad

Above Background Data from U.S.G.S. Topographic Map Scale: 1"=2000'

Contour Interval 10'

When elevation is shown hereon it is the ground elevation of the location stake. Review this plat and inform us immediately of any possible discrepancy.



LAND SURVEYORS OF OKLAHOMA

