API NUMBER: 073 26019

Disposal

Straight Hole

OKLAHOMA CORPORATION COMMISSION OIL & GAS CONSERVATION DIVISION P.O. BOX 52000 **OKLAHOMA CITY, OK 73152-2000** (Rule 165:10-3-1)

04/19/2018 Approval Date: Expiration Date: 10/19/2018

PERMIT TO DRILL								
WELL LOCATION: Sec: 33 Twp: 16N Rge: 5W	V County: KINGF	FISHER						
SPOT LOCATION: SE SW SE SE		SOUTH FROM EA	ST					
	SECTION LINES:	215 66	3					
Lease Name: WHIRLWIND SWD	Well No:	1	Well will be	215 feet from nearest unit or lease boundary.				
Operator HINKLE OIL & GAS INC Name:		Telephone: 40584	80924	OTC/OCC Number: 21639 0				
HINKLE OIL & GAS INC			JOHN W. WASWO					
5600 N MAY AVE STE 295		6417 NORTH ASBURY AVENUE						
OKLAHOMA CITY, OK		OKLAHOMA CITY	OK 73132					
Formation(s) (Permit Valid for Listed For Name 1 WILCOX 2 3 4 5	Depth 7970	6 7 8 9 10	Name	Depth				
Spacing Orders: No Spacing	Location Exception C	Orders:		ncreased Density Orders:				
Pending CD Numbers:			S	pecial Orders:				
Total Depth: 8400 Ground Elevation: 10	O48 Surface C	Casing: 220	Depth	to base of Treatable Water-Bearing FM: 170				
Under Federal Jurisdiction: No	Fresh Water S	Supply Well Drilled: N	lo	Surface Water used to Drill: No				
PIT 1 INFORMATION		Approv	ved Method for disposal of Drillin	ng Fluids:				
Type of Pit System: CLOSED Closed System Means	Steel Pits							
Type of Mud System: WATER BASED			e time land application (REQ					
Chlorides Max: 4000 Average: 1800 Is depth to top of ground water greater than 10ft below by Within 1 mile of municipal water well? N Wellhead Protection Area? N Pit is located in a Hydrologically Sensitive Area.	ase of pit? Y	H. CL	OSED SYSTEM=STEEL PITS	PER OPERATOR REQUEST				
Category of Pit: C								
Liner not required for Category: C								
Liner not required for Category: C								

Additional Surface Owner Address City, State, Zip EDMOND, OK 73013 JAMES M. WASWO 16204 STILLMEADOWS DR.

Notes:

Pit Location Formation: KINGMAN

Category Description

HYDRAULIC FRACTURING 4/19/2018 - G71 - OCC 165:10-3-10 REQUIRES:


1) PRIOR TO COMMENCEMENT OF HYDRAULIC FRACTURING OPERATIONS FOR HORIZONTAL WELLS, NOTICE GIVEN FIVE BUSINESS DAYS IN ADVANCE TO OFFSET OPERATORS WITH WELLS COMPLETED IN THE SAME COMMON SOURCE OF SUPPLY WITHIN 1/2 MILE;

2) WITH NOTICE ALSO GIVEN 48 HOURS IN ADVANCE OF HYDRAULIC FRACTURING ALL WELLS TO BOTH THE OCC CENTRAL OFFICE AND LOCAL DISTRICT OFFICES, USING THE "FRAC NOTICE FORM" FOUND AT THE FOLLOWING LINK:

OCCEWEB.COM/OG/OGFORMS.HTML; AND,

3) THE CHEMICAL DISCLOSURE OF HYDRAULIC FRACTURING INGREDIENTS FOR ALL WELLS TO BE REPORTED TO FRACFOCUS WITHIN 60 DAYS AFTER THE CONCLUSION THE HYDRAULIC FRACTURING OPERATIONS, USING THE FOLLOWING LINK: FRACFOCUS.ORG

SPACING 4/19/2018 - G71 - N/A - DISPOSAL WELL



KINGFISHER _County, Oklahoma 216'FSL - 663'FEL Section 33 Township 16N Range 05W I.M. Y: 301331N X: 2080859E Y: 301279N X: 2075564E GRID NORTH ZONE BEARINGS ARE GR IA SPC, NAD 27, N Y: (298697)N X: (2080860)E Y: 298647N X: 2075573E Y: 296062N X: 2080861E Y: (296039)N LATITUDE: <u>N35°48'49.0"</u> LONGITUDE: <u>W97°43'46.3"</u> LATITUDE: <u>N35.813613</u> LONGITUDE: <u>W97.729518</u> GPS OBSERVATION: STATE PLANE NAD 27 OKLAHOMA NORTH ZONE Y: 296273N X: 2080199E Operator: Hinkle Oil and Gas, Inc. Date Staked: 4/6/18 Lease Name: Whirlwind SWD Well No.: ____#1___ Elevation: 1048' Topography and Vegetation: CULTIVATION Good Drill Site? YES Reference or Alt. Location Stakes Set: NONE Best Accessibility to Location: FROM COUNTY ROAD Distance and Direction from Hwy. Jct. or town: FROM CASHION, HEAD WEST 2.8 MILES ON CO. RD. E0840, THEN NORTH 1.0 MILE ON CO. RD, N2960, THEN WEST 0.1 MILE, LOCATION IS ON NORTH SIDE OF COUNTY ROAD. Po. 80X 960
MEKKER, OK 74855

Gateway Services Group, ILC

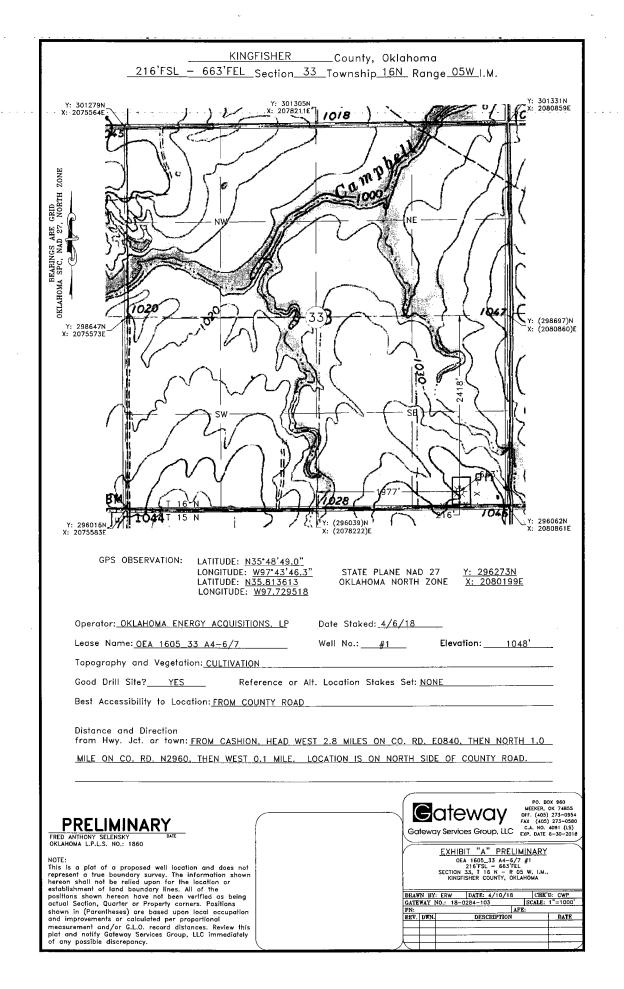
CA. NO. 4081 (LS)

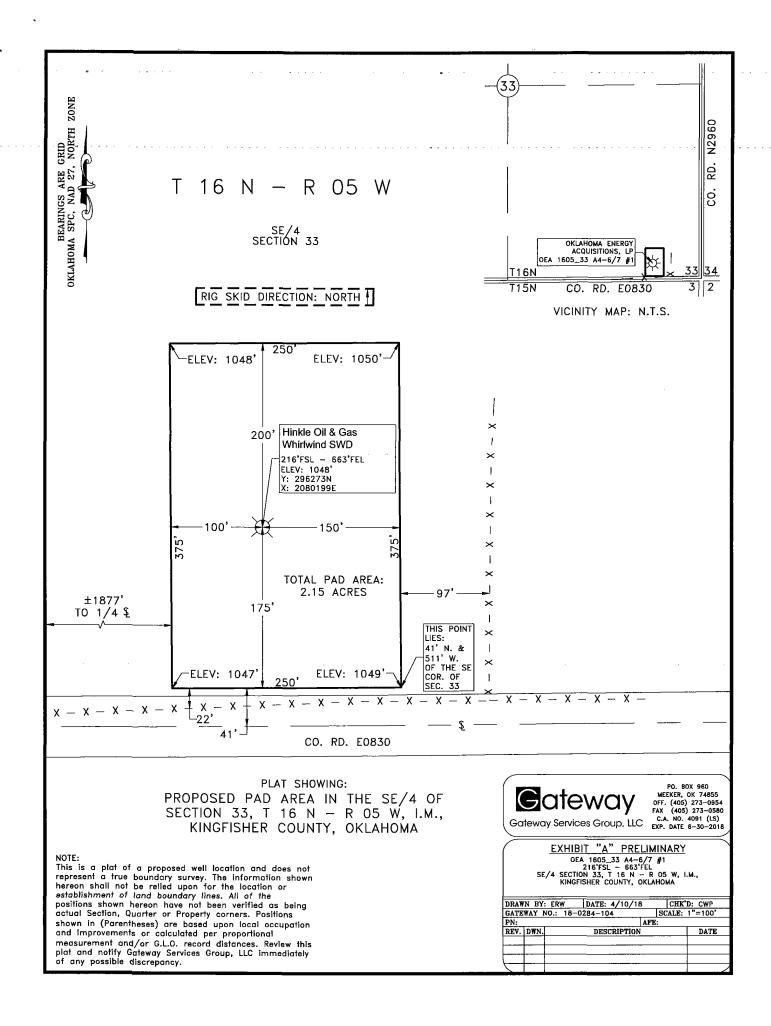
CP. DATE 6-30-2018 FRED ANTHONY SELENSKY OKLAHOMA L.P.L.S. NO.: 1860 EXHIBIT "A" PRELIMINARY

OEA 1605_33 A4-5/7 #1

216*FSL - 663*FEL

SECTION 33, T 16 N - R 05 W, 1.M.,
KINGFISHER COUNTY, OKLAHOMA NOTE:
This is a plat of a proposed well location and does not represent a true boundary survey. The information shown hereon shall not be relied upon for the location or establishment of land boundary lines. All of the positions shown hereon have not been verified as being actual Section, Quarter or Property corners. Positions shown in (Parentheses) are based upon local occupation and improvements or calculated per proportional measurement and/or G.L.O. record distances. Review this plat and notify Gatewy Services Group, LLC immediately of any possible discrepancy. DRAWN BY: ERW DATE: 4/10/18 GATEWAY NO.: 18-0284-102 CHK'D: CWP SCALE: 1"=1000 AFE: PN: REV. DWN. DESCRIPTION





SECTION 33, T 16 N - R 05 W, I.M., KINGFISHER COUNTY, OKLAHOMA



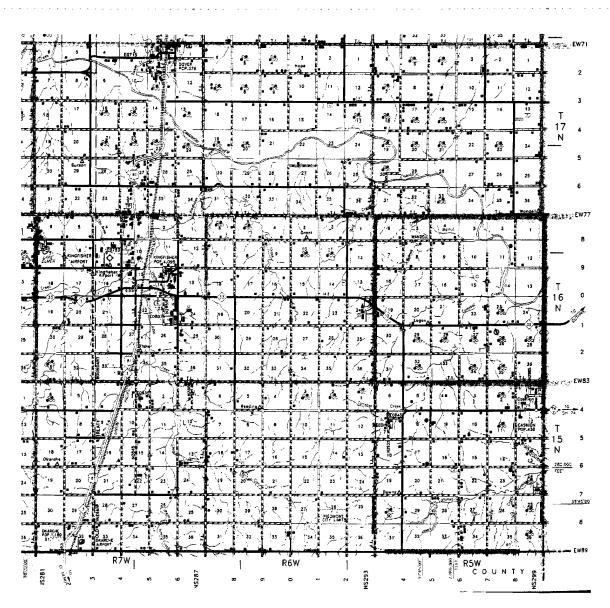




EXHIBIT "A" PRELIMINARY

OEA 1605_33 A4-6/7 #1

216'FSL - 663'FEL

SECTION 33, T 16 N - R 05 W, I.M.,
KINGFISHER COUNTY, OKLAHOMA

DRAW	N BY	: ERW	DATE: 4/10/18	3	CHK'	D: CWP	
GATEWAY NO.: 18-0284-105					SCALE: NTS		
PN:				AFE:			
REV.	DWN.		DESCRIPTION			DATE	
			•				
	<u> </u>						
$\overline{}$							$\overline{}$